



Address and Property Name	Subdivision	Construction Date	Site No.	Contributing to Local District	Contributing to National Register Historic District
2840 19th Street	Edgewood	1956	5BL10866	Noncontributing	Noncontributing
350 20th Street	Interurban Park	1954	5BL10890	Noncontributing	Noncontributing
2811 20th Street	Edgewood	1956	5BL10864	Noncontributing	Noncontributing
2990 20th Street	Edgewood	1956	5BL10871	Noncontributing	Noncontributing
385 21st Street	Interurban Park	1954	5BL10891	Noncontributing	Noncontributing
2840 21st Street	Edgewood	1955	5BL10867	Noncontributing	Noncontributing
2841 21st Street	Edgewood	1955	5BL10868	Noncontributing	Noncontributing
2901 21st Street	Edgewood	1956	5BL10869	Noncontributing	Noncontributing
2921 21st Street	Edgewood	1957	5BL10870	Noncontributing	Noncontributing
395 27th Street	Highland Park	1952	5BL10883	Contributing	Contributing
345 28th Street	Highland Park	1954	5BL10880	Contributing	Contributing
365 30th Street	Highland Park	1954	5BL10881	Contributing	Contributing
710 30th Street	Baseline	1961	5BL10856	Noncontributing	Noncontributing
755 31st Street	Baseline	1961	5BL10859	Noncontributing	Noncontributing
785 31st Street	Baseline	1961	5BL10860	Noncontributing	Noncontributing
750 32nd Street	Baseline	1961	5BL10858	Noncontributing	Noncontributing
975 36th Street	Baseline	1961	5BL10862	Noncontributing	Noncontributing
715 37th Street	Baseline	1961	5BL10857	Noncontributing	Noncontributing
965 37th Street	Baseline	1961	5BL10861	Noncontributing	Noncontributing
370 South 40th Street	Martin Acres	1956	5BL10902	Contributing	Contributing

Surveyed Fioperales by Screec Address						
Address and Property Name	Subdivision	Construction Date	Site No.	Contributing to Local District	Contributing to National Register Historic District	
465 South 40th Street	Martin Acres	1956	5BL10904	Contributing	Contributing	
305 South 42nd Street	Martin Acres	1956	5BL10900	Contributing	Contributing	
610 South 41st Street	Martin Acres	1960	5BL10909	Contributing	Noncontributing	
605 South 42nd Street	Martin Acres	1958	5BL10908	Contributing	Noncontributing	
430 South 43rd Street	Martin Acres	1957	5BL10903	Contributing	Contributing	
525 South 43rd Street	Martin Acres	1959	5BL10906	Contributing	Noncontributing	
555 South 43rd Street	Martin Acres	1959	5BL10907	Contributing	Noncontributing	
345 South 44th Street	Martin Acres	1957	5BL10901	Contributing	Contributing	
470 South 44th Street	Martin Acres	1957	5BL10905	Contributing	Contributing	
730 South 45th Street	Martin Acres	1959	5BL10910	Contributing	Noncontributing	
1500 Alpine Street	Sunset Hills	1957	5BL10927	Noncontributing	Noncontributing	
1840 Alpine Avenue	Sunset HIIIs	1958	5BL10932	Noncontributing	Noncontributing	
4160 East Aurora Avenue	Park East	1965	5BL10923	Noncontributing	Noncontributing	
2110 Baseline Road	Interurban Park	1948	5BL10896	Noncontributing	Noncontributing	

Address and Property Name	Subdivision	Construction Date	Site No.	Contributing to Local District	Contributing to National Register Historic District	
375 Bates Avenue	Highland Park	1957	5BL10882	Contributing	Noncontributing	
1290 Berea Drive	Table Mesa	1964	5BL10943	Noncontributing	Noncontributing	
1295 Berea Drive	Table Mesa	1964	5BL10944	Noncontributing	Noncontributing	
3625 Berkley Avenue	Martin Acres	1961	5BL10911	Contributing	Noncontributing	
1770 Bluebell Avenue	Interurban Park	1951	5BL10892	Noncontributing	Noncontributing	
1860 Bluebell Avenue	Interurban Park	1951	5BL10894	Noncontributing	Noncontributing	
704 Brooklawn Drive	Wagoner Manor	1955	5BL10958	Noncontributing	Noncontributing	
802 Brooklawn Drive	Wagoner Manor	1955	5BL10959	Noncontributing	Noncontributing	
809 Brooklawn Drive	Wagoner Manor	1956	5BL10960	Noncontributing	Noncontributing	
4317 Butler Circle	Table Mesa	1966	5BL10954	Noncontributing	Noncontributing	
4380 Butler Circle	Table Mesa	1965	5BL10955	Noncontributing	Noncontributing	
412 Christmas Tree Drive	Flatirons Park	1956	5BL10872	Noncontributing	Noncontributing	
425 Christmas Tree Drive	Flatirons Park	1960	5BL10873	Noncontributing	Noncontributing	
850 Circle Drive	Flatirons Park	1954	5BL10874	Noncontributing	Noncontributing	
825 Circle Drive	Flatirons Park	1956	5BL10875	Noncontributing	Noncontributing	
320 Colgate Avenue	Highland Park	1957	5BL10879	Contributing	Noncontributing	

Address and	Subdivision	Construction	Site No.	Contributing to	outing to Contributing to	
Property Name		Date		Local District	National Register Historic District	
2147-2149	Interurban	1950	5BL10897	Noncontributing	Noncontributing	
Columbine Avenue	Park					
2220 Columbine Avenue	Interurban Park	1950	5BL10898	Noncontributing	Noncontributing	
		4045	EDI 40000	Ni	Newscattile	
2231 Columbine Avenue	Interurban Park	1945	5BL10899	Noncontributing	Noncontributing	
2765 Darley Avenue	Table Mesa	1967	5BL10951	Noncontributing	Noncontributing	
2590 Dartmouth Avenue	Highland Park	1958	5BL10887	Contributing	Noncontributing	
3190 Dover Drive	Highland Park	1958	5BL10889	Contributing	Noncontributing	
4281 Eaton Court	Park East	1966	5BL10925	Noncontributing	Noncontributing	
1980 Edgewood Drive	Edgewood	1958	5BL10863	Noncontributing	Noncontributing	
2247 Edgewood Drive	Edgewood	1957	5BL10865	Noncontributing	Noncontributing	
4280 Evans Drive	Park East	1965	5BL10924	Noncontributing	Noncontributing	
1240 Fairfield Drive	Table Mesa	1965	5BL10942	Noncontributing	Noncontributing	
3992 Fuller Court	Martin Acres	1960	5BL10912	Contributing	Noncontributing	
820 Gilpin Drive	Park East	1965	5BL10916	Noncontributing	Noncontributing	
4055 Gilpin Drive	Park East	1965	5BL10921	Noncontributing	Noncontributing	
4145 Gilpin Drive	Park East	1967	5BL10922	Noncontributing	Noncontributing	
4395 Grinnell Avenue	Table Mesa	1966	5BL10956	Noncontributing	Noncontributing	
609 Hartford Drive	Table Mesa	1963	5BL10936	Noncontributing	Noncontributing	

Surveyed Properties by Street Address						
Address and Property Name	Subdivision	Construction Date	Site No.	Contributing to Local District	Contributing to National Register Historic District	
1070 Harford Drive	Table Mesa	1964	5BL10939	Noncontributing	Noncontributing	
2220 Hillsdale Circle	Table Mesa	1966	5BL10948	Noncontributing	Noncontributing	
845 Inca Parkway	Park East	1965	5BL10918	Noncontributing	Noncontributing	
851 Inca Parkway	Park East	1965	5BL10919	Noncontributing	Noncontributing	
4658 Ingram Court	Martin Acres	1961	5BL10914	Contributing	Noncontributing	
1195 Ithaca Drive	Table Mesa	1965	5BL10941	Noncontributing	Noncontributing	
1390 Ithaca Drive	Table Mesa	1966	5BL10945	Noncontributing	Noncontributing	
1110 Judson Drive	Table Mesa	1966	5BL10940	Noncontributing	Noncontributing	
1470 Judson Drive	Table Mesa	1967	5BL10946	Noncontributing	Noncontributing	
2475 Kenwood Drive	Highland Park	1961	5BL10886	Contributing	Noncontributing	
1805 King Avenue	Interurban Park	1967	5BL10893	Noncontributing	Noncontributing	
2180 Kohler Drive	Highland Park	1961	5BL10885	Contributing	Noncontributing	
2805 Lagrange Court	Table Mesa	1966	5BL10952	Noncontributing	Noncontributing	
2825 Lagrange Court	Table Mesa	1966	5BL10953	Noncontributing	Noncontributing	
464 South Lashley Lane	Highland Park	1956	5BL10884	Contributing	Contributing	
4420 Ludlow Street	Table Mesa	1967	5BL10957	Noncontributing	Noncontributing	
2032 Mariposa Avenue	Interurban Park	1951	5BL10895	Noncontributing	Noncontributing	

Surveyed Hoperties by Street Address						
Address and Property Name	Subdivision	Construction Date	Site No.	Contributing to Local District	Contributing to National Register Historic District	
4550 Martin Drive	Martin Acres	1957	5BL10913	Contributing	Contributing	
930 Miami Way	Table Mesa	1966	5BL10937	Noncontributing	Noncontributing	
735 Morgan Drive	Park East	1967	5BL10915	Noncontributing	Noncontributing	
990 Morgan Drive	Park East	1966	5BL10920	Noncontributing	Noncontributing	
1547 North Street	Sunset Hills	1952	5BL10930	Noncontributing	Noncontributing	
1584 North Street	Sunset Hills	1950	5BL10931	Noncontributing	Noncontributing	
825 Orman Drive	Park East	1967	5BL10917	Noncontributing	Noncontributing	
2795 Regis Drive	Highland Park	1962	5BL10878	Contributing	Noncontributing	
2605 Stanford Avenue	Highland Park	1963	5BL10877	Contributing	Noncontributing	
2710 Stanford Avenue	Highland Park	1960	5BL10888	Contributing	Noncontributing	
2695 Stephens Road	Table Mesa	1963	5BL10950	Noncontributing	Noncontributing	
1505 Sunset Boulevard	Sunset Hills	1950	5BL10928	Noncontributing	Noncontributing	
1526 Sunset Boulevard	Sunset Hills	1954-1958	5BL10929	Noncontributing	Noncontributing	
2820 Table Mesa Drive	Table Mesa	1967	5BL10934	Noncontributing	Noncontributing	
2165 Table Mesa Drive	Table Mesa	1966	5BL10947	Noncontributing	Noncontributing	
4621 Talbot Drive	Park East	1966	5BL10926	Noncontributing	Noncontributing	
2605 Vassar Drive	Table Mesa	1963	5BL10933	Noncontributing	Noncontributing	
2650 Vassar Drive	Table Mesa	1963	5BL10949	Noncontributing	Noncontributing	

Survey Log for Survey of Post-World War II Residential Architecture, Boulder, Colorado Surveyed Properties by Street Address						
Address and Property Name						
3005 Vassar Drive	Table Mesa	1965	5BL10935	Noncontributing	Noncontributing	
870 Willow Brook Road	Flatirons Park	1959	5BL10876	Noncontributing	Noncontributing	
985 Yale Road	Table Mesa	1966	5BL10938	Noncontributing	Noncontributing	

Survey L	Survey Log for Survey of Post-World War II Residential Architecture, Boulder, Colorado							
	Surveyed Properties by Site Number							
Site No.	Address and Property Name	Construction Date	Contributing to Local District	Contributing to National Register Historic District				
5BL10856	710 30th Street	1961	Noncontributing	Noncontributing				
5BL10857	715 37th Street	1961	Noncontributing	Noncontributing				
5BL10858	750 32nd Street	1961	Noncontributing	Noncontributing				
5BL10859	755 31st Street	1961	Noncontributing	Noncontributing				
5BL10860	785 31st Street	1961	Noncontributing	Noncontributing				
5BL10861	965 37th Street	1961	Noncontributing	Noncontributing				
5BL10862	975 36th Street	1961	Noncontributing	Noncontributing				
5BL10863	1980 Edgewood Drive	1958	Noncontributing	Noncontributing				
5BL10864	2811 20th Street	1956	Noncontributing	Noncontributing				
5BL10865	2247 Edgewood Drive	1957	Noncontributing	Noncontributing				
5BL10866	2840 19th Street	1956	Noncontributing	Noncontributing				
5BL10867	2840 21st Street	1955	Noncontributing	Noncontributing				

Site No.	Address and Property Name	Construction Date	Contributing to Local District	Contributing to National Register Historic District
5BL10868	2841 21st Street	1955	Noncontributing	Noncontributing
5BL10869	2901 21st Street	1956	Noncontributing	Noncontributing
5BL10870	2921 21st Street	1957	Noncontributing	Noncontributing
5BL10871	2990 20th Street	1956	Noncontributing	Noncontributing
5BL10872	412 Christmas Tree Drive	1956	Noncontributing	Noncontributing
5BL10873	425 Christmas Tree Drive	1960	Noncontributing	Noncontributing
5BL10874	850 Circle Drive	1954	Noncontributing	Noncontributing
5BL10875	825 Circle Drive	1956	Noncontributing	Noncontributing
5BL10876	870 Willow Brook Road	1959	Noncontributing	Noncontributing
5BL10877	2605 Stanford Avenue	1963	Contributing	Noncontributing
5BL10878	2795 Regis Drive	1962	Contributing	Noncontributing
5BL10879	320 Colgate Avenue	1957	Contributing	Noncontributing
5BL10880	345 28th Street	1954	Contributing	Contributing
5BL10881	365 30th Street	1954	Contributing	Contributing
5BL10882	375 Bates Avenue	1957	Contributing	Noncontributing
5BL10883	395 27th Street	1952	Contributing	Contributing
5BL10884	464 South Lashley Lane	1956	Contributing	Contributing
5BL10885	2180 Kohler Drive	1961	Contributing	Noncontributing
5BL10886	2475 Kenwood Drive	1961	Contributing	Noncontributing
5BL10887	2590 Dartmouth Avenue	1958	Contributing	Noncontributing

Site No.	Address and Property Name	Construction Date	Contributing to Local District	Contributing to National Register Historic District			
5BL10888	2710 Stanford Avenue	1960	Contributing	Noncontributing			
5BL10889	3190 Dover Drive	1958	Contributing	Noncontributing			
5BL10890	350 20th Street	1954	Noncontributing	Noncontributing			
5BL10891	385 21st Street	1954	Noncontributing	Noncontributing			
5BL10892	1770 Bluebell Avenue	1951	Noncontributing	Noncontributing			
5BL10893	1805 King Avenue	1967	Noncontributing	Noncontributing			
5BL10894	1860 Bluebell Avenue	1951	Noncontributing	Noncontributing			
5BL10895	2032 Mariposa Avenue	1951	Noncontributing	Noncontributing			
5BL10896	2110 Baseline Road	1948	Noncontributing	Noncontributing			
5BL10897	2147-2149 Columbine Avenue	1950	Noncontributing	Noncontributing			
5BL10898	2220 Columbine Avenue	1950	Noncontributing	Noncontributing			
5BL10899	2231 Columbine Avenue	1945	Noncontributing	Noncontributing			
5BL10900	305 South 42nd Street	1956	Contributing	Contributing			
5BL10901	345 South 44th Street	1957	Contributing	Contributing			
5BL10902	370 South 40th Street	1956	Contributing	Contributing			
5BL10903	430 South 43rd Street	1957	Contributing	Contributing			
5BL10904	465 South 40th Street	1956	Contributing	Contributing			
5BL10905	470 South 44th Street	1957	Contributing	Contributing			
5BL10906	525 South 43rd Street	1959	Contributing	Noncontributing			
5BL10907	555 South 43rd Street	1959	Contributing	Noncontributing			

Site No.	Address and Property Name	Construction Date	Contributing to Local District	Contributing to National Register Historic District
5BL10908	605 South 42nd Street	1958	Contributing	Noncontributing
5BL10909	610 South 41st Street	1960	Contributing	Noncontributing
5BL10910	730 South 45th Street	1959	Contributing	Noncontributing
5BL10911	3625 Berkley Avenue	1961	Contributing	Noncontributing
5BL10912	3992 Fuller Court	1960	Contributing	Noncontributing
5BL10913	4550 Martin Drive	1957	Contributing	Contributing
5BL10914	4658 Ingram Court	1961	Contributing	Noncontributing
5BL10915	735 Morgan Drive	1967	Noncontributing	Noncontributing
5BL10916	820 Gilpin Drive	1965	Noncontributing	Noncontributing
5BL10917	825 Orman Drive	1967	Noncontributing	Noncontributing
5BL10918	845 Inca Parkway	1965	Noncontributing	Noncontributing
5BL10919	851 Inca Parkway	1965	Noncontributing	Noncontributing
5BL10920	990 Morgan Drive	1966	Noncontributing	Noncontributing
5BL10921	4055 Gilpin Drive	1965	Noncontributing	Noncontributing
5BL10922	4145 Gilpin Drive	1967	Noncontributing	Noncontributing
5BL10923	4160 East Aurora Avenue	1965	Noncontributing	Noncontributing
5BL10924	4280 Evans Drive	1965	Noncontributing	Noncontributing
5BL10925	4281 Eaton Court	1966	Noncontributing	Noncontributing
5BL10926	4621 Talbot Drive	1966	Noncontributing	Noncontributing
5BL10927	1500 Alpine Street	1957	Noncontributing	Noncontributing

Site No.	Address and Property Name	Construction Date	Contributing to Local District	Contributing to National Register Historic District
5BL10928	1505 Sunset Boulevard	1950	Noncontributing	Noncontributing
5BL10929	1526 Sunset Boulevard	1954-1958	Noncontributing	Noncontributing
5BL10930	1547 North Street	1952	Noncontributing	Noncontributing
5BL10931	1584 North Street	1950	Noncontributing	Noncontributing
5BL10932	1840 Alpine Avenue	1958	Noncontributing	Noncontributing
5BL10933	2605 Vassar Drive	1963	Noncontributing	Noncontributing
5BL10934	2820 Table Mesa Drive	1967	Noncontributing	Noncontributing
5BL10935	3005 Vassar Drive	1965	Noncontributing	Noncontributing
5BL10936	609 Hartford Drive	1963	Noncontributing	Noncontributing
5BL10937	930 Miami Way	1966	Noncontributing	Noncontributing
5BL10938	985 Yale Road	1966	Noncontributing	Noncontributing
5BL10939	1070 Harford Drive	1964	Noncontributing	Noncontributing
5BL10940	1110 Judson Drive	1966	Noncontributing	Noncontributing
5BL10941	1195 Ithaca Drive	1965	Noncontributing	Noncontributing
5BL10942	1240 Fairfield Drive	1965	Noncontributing	Noncontributing
5BL10943	1290 Berea Drive	1964	Noncontributing	Noncontributing
5BL10944	1295 Berea Drive	1964	Noncontributing	Noncontributing
5BL10945	1390 Ithaca Drive	1966	Noncontributing	Noncontributing
5BL10946	1470 Judson Drive	1967	Noncontributing	Noncontributing
5BL10947	2165 Table Mesa Drive	1966	Noncontributing	Noncontributing

Site No.	Address and Property Name	Construction Date	Contributing to Local District	Contributing to National Register Historic District
5BL10948	2220 Hillsdale Circle	1966	Noncontributing	Noncontributing
5BL10949	2650 Vassar Drive	1963	Noncontributing	Noncontributing
5BL10950	2695 Stephens Road	1963	Noncontributing	Noncontributing
5BL10951	2765 Darley Avenue	1967	Noncontributing	Noncontributing
5BL10952	2805 Lagrange Court	1966	Noncontributing	Noncontributing
5BL10953	2825 Lagrange Court	1966	Noncontributing	Noncontributing
5BL10954	4317 Butler Circle	1966	Noncontributing	Noncontributing
5BL10955	4380 Butler Circle	1965	Noncontributing	Noncontributing
5BL10956	4395 Grinnell Avenue	1966	Noncontributing	Noncontributing
5BL10957	4420 Ludlow Street	1967	Noncontributing	Noncontributing
5BL10958	704 Brooklawn Drive	1955	Noncontributing	Noncontributing
5BL10959	802 Brooklawn Drive	1955	Noncontributing	Noncontributing
5BL10960	809 Brooklawn Drive	1956	Noncontributing	Noncontributing

Subdivision	Site No.	Address and Property Name	Construction Date	Contributing to Local District	Contributing to National Register Historic District
Baseline	5BL10856	710 30th Street	1961	Noncontributing	Noncontributing
Baseline	5BL10857	715 37th Street	1961	Noncontributing	Noncontributing
Baseline	5BL10858	750 32nd Street	1961	Noncontributing	Noncontributing

Subdivision	Site No.	Address and Property Name	Construction Date	Contributing to Local District	Contributing to National Register Historic District
Baseline	5BL10859	755 31st Street	1961	Noncontributing	Noncontributing
Baseline	5BL10860	785 31st Street	1961	Noncontributing	Noncontributing
Baseline	5BL10861	965 37th Street	1961	Noncontributing	Noncontributing
Baseline	5BL10862	975 36th Street	1961	Noncontributing	Noncontributing
Baseline	5BL10863	1980 Edgewood Drive	1958	Noncontributing	Noncontributing
Baseline	5BL10864	2811 20th Street	1956	Noncontributing	Noncontributing
Edgewood	5BL10865	2247 Edgewood Drive	1957	Noncontributing	Noncontributing
Edgewood	5BL10866	2840 19th Street	1956	Noncontributing	Noncontributing
Edgewood	5BL10867	2840 21st Street	1955	Noncontributing	Noncontributing
Edgewood	5BL10868	2841 21st Street	1955	Noncontributing	Noncontributing
Edgewood	5BL10869	2901 21st Street	1956	Noncontributing	Noncontributing
Edgewood	5BL10870	2921 21st Street	1957	Noncontributing	Noncontributing
Edgewood	5BL10871	2990 20th Street	1956	Noncontributing	Noncontributing
Flatirons Park	5BL10872	412 Christmas Tree Drive	1956	Noncontributing	Noncontributing
Flatirons Park	5BL10873	425 Christmas Tree Drive	1960	Noncontributing	Noncontributing
Flatirons Park	5BL10874	850 Circle Drive	1954	Noncontributing	Noncontributing
Flatirons Park	5BL10875	825 Circle Drive	1956	Noncontributing	Noncontributing

Subdivision	Site No.	Address and Property Name	Construction Date	Contributing to Local District	Contributing to National Register Historic District
Flatirons Park	5BL10876	870 Willow Brook Road	1959	Noncontributing	Noncontributing
Highland Park	5BL10877	2605 Stanford Avenue	1963	Contributing	Noncontributing
Highland Park	5BL10878	2795 Regis Drive	1962	Contributing	Noncontributing
Highland Park	5BL10879	320 Colgate Avenue	1957	Contributing	Noncontributing
Highland Park	5BL10880	345 28th Street	1954	Contributing	Contributing
Highland Park	5BL10881	365 30th Street	1954	Contributing	Contributing
Highland Park	5BL10882	375 Bates Avenue	1957	Contributing	Noncontributing
Highland Park	5BL10883	395 27th Street	1952	Contributing	Contributing
Highland Park	5BL10884	464 South Lashley Lane	1956	Contributing	Contributing
Highland Park	5BL10885	2180 Kohler Drive	1961	Contributing	Noncontributing
Highland Park	5BL10886	2475 Kenwood Drive	1961	Contributing	Noncontributing
Highland Park	5BL10887	2590 Dartmouth Avenue	1958	Contributing	Noncontributing
Highland Park	5BL10888	2710 Stanford Avenue	1960	Contributing	Noncontributing
Highland Park	5BL10889	3190 Dover Drive	1958	Contributing	Noncontributing
Interurban Park	5BL10890	350 20th Street	1954	Noncontributing	Noncontributing
Interurban Park	5BL10891	385 21st Street	1954	Noncontributing	Noncontributing

., ., ., ., ., ., ., ., ., ., ., ., ., .					
Subdivision	Site No.	Address and Property Name	Construction Date	Contributing to Local District	Contributing to National Register Historic District
Interurban Park	5BL10892	1770 Bluebell Avenue	1951	Noncontributing	Noncontributing
Interurban Park	5BL10893	1805 King Avenue	1967	Noncontributing	Noncontributing
Interurban Park	5BL10894	1860 Bluebell Avenue	1951	Noncontributing	Noncontributing
Interurban Park	5BL10895	2032 Mariposa Avenue	1951	Noncontributing	Noncontributing
Interurban Park	5BL10896	2110 Baseline Road	1948	Noncontributing	Noncontributing
Interurban Park	5BL10897	2147-2149 Columbine Avenue	1950	Noncontributing	Noncontributing
Interurban Park	5BL10898	2220 Columbine Avenue	1950	Noncontributing	Noncontributing
Interurban Park	5BL10899	2231 Columbine Avenue	1945	Noncontributing	Noncontributing
Martin Acres	5BL10900	305 South 42nd Street	1956	Contributing	Contributing
Martin Acres	5BL10901	345 South 44th Street	1957	Contributing	Contributing
Martin Acres	5BL10902	370 South 40th Street	1956	Contributing	Contributing
Martin Acres	5BL10903	430 South 43rd Street	1957	Contributing	Contributing
Martin Acres	5BL10904	465 South 40th Street	1956	Contributing	Contributing

Subdivision	Site No.	Address and Property Name	Construction Date	Contributing to Local District	Contributing to National Register Historic District
Martin Acres	5BL10905	470 South 44th Street	1957	Contributing	Contributing
Martin Acres	5BL10906	525 South 43rd Street	1959	Contributing	Noncontributing
Martin Acres	5BL10907	555 South 43rd Street	1959	Contributing	Noncontributing
Martin Acres	5BL10908	605 South 42nd Street	1958	Contributing	Noncontributing
Martin Acres	5BL10909	610 South 41st Street	1960	Contributing	Noncontributing
Martin Acres	5BL10910	730 South 45th Street	1959	Contributing	Noncontributing
Martin Acres	5BL10911	3625 Berkley Avenue	1961	Contributing	Noncontributing
Martin Acres	5BL10912	3992 Fuller Court	1960	Contributing	Noncontributing
Martin Acres	5BL10913	4550 Martin Drive	1957	Contributing	Contributing
Martin Acres	5BL10914	4658 Ingram Court	1961	Contributing	Noncontributing
Park East	5BL10915	735 Morgan Drive	1967	Noncontributing	Noncontributing
Park East	5BL10916	820 Gilpin Drive	1965	Noncontributing	Noncontributing
Park East	5BL10917	825 Orman Drive	1967	Noncontributing	Noncontributing
Park East	5BL10918	845 Inca Parkway	1965	Noncontributing	Noncontributing
Park East	5BL10919	851 Inca Parkway	1965	Noncontributing	Noncontributing
Park East	5BL10920	990 Morgan Drive	1966	Noncontributing	Noncontributing

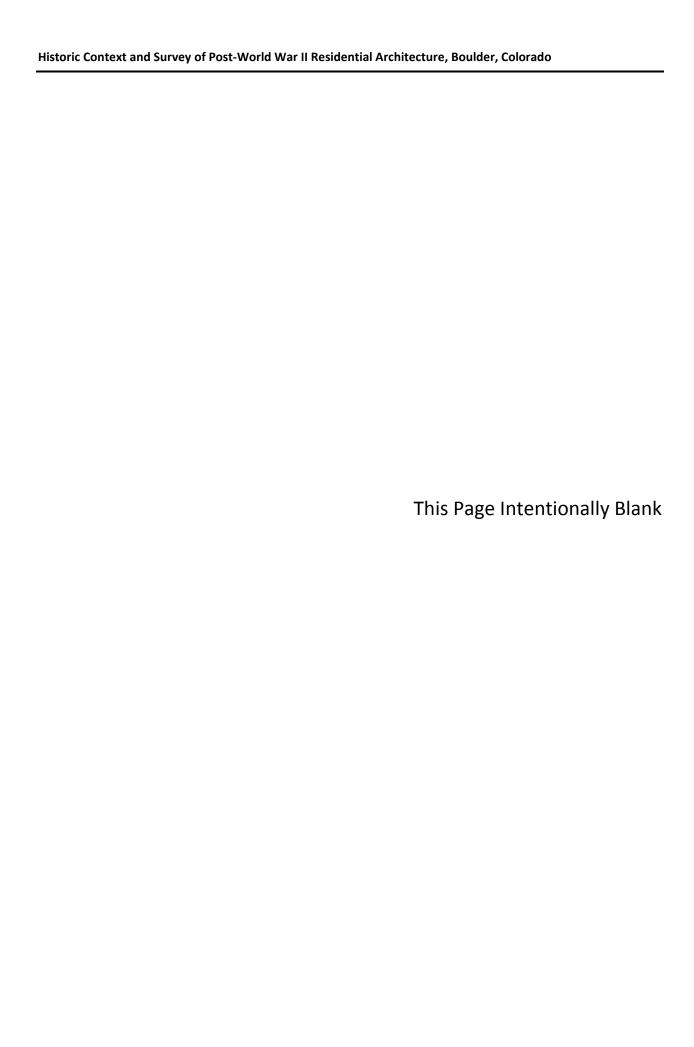
Subdivision	Site No.	Address and Property Name	Construction Date	Contributing to Local District	Contributing to National Register Historic District
Park East	5BL10921	4055 Gilpin Drive	1965	Noncontributing	Noncontributing
Park East	5BL10922	4145 Gilpin Drive	1967	Noncontributing	Noncontributing
Park East	5BL10923	4160 East Aurora Avenue	1965	Noncontributing	Noncontributing
Park East	5BL10924	4280 Evans Drive	1965	Noncontributing	Noncontributing
Park East	5BL10925	4281 Eaton Court	1966	Noncontributing	Noncontributing
Park East	5BL10926	4621 Talbot Drive	1966	Noncontributing	Noncontributing
Sunset Hills	5BL10927	1500 Alpine Street	1957	Noncontributing	Noncontributing
Sunset Hills	5BL10928	1505 Sunset Boulevard	1950	Noncontributing	Noncontributing
Sunset Hills	5BL10929	1526 Sunset Boulevard	1954-1958	Noncontributing	Noncontributing
Sunset Hills	5BL10930	1547 North Street	1952	Noncontributing	Noncontributing
Sunset Hills	5BL10931	1584 North Street	1950	Noncontributing	Noncontributing
Sunset Hills	5BL10932	1840 Alpine Avenue	1958	Noncontributing	Noncontributing
Table Mesa	5BL10933	2605 Vassar Drive	1963	Noncontributing	Noncontributing
Table Mesa	5BL10934	2820 Table Mesa Drive	1967	Noncontributing	Noncontributing
Table Mesa	5BL10935	3005 Vassar Drive	1965	Noncontributing	Noncontributing
Table Mesa	5BL10936	609 Hartford Drive	1963	Noncontributing	Noncontributing
Table Mesa	5BL10937	930 Miami Way	1966	Noncontributing	Noncontributing

Subdivision	Site No.	Address and Property Name	Construction Date	Contributing to Local District	Contributing to National Register Historic District
Table Mesa	5BL10938	985 Yale Road	1966	Noncontributing	Noncontributing
Table Mesa	5BL10939	1070 Harford Drive	1964	Noncontributing	Noncontributing
Table Mesa	5BL10940	1110 Judson Drive	1966	Noncontributing	Noncontributing
Table Mesa	5BL10941	1195 Ithaca Drive	1965	Noncontributing	Noncontributing
Table Mesa	5BL10942	1240 Fairfield Drive	1965	Noncontributing	Noncontributing
Table Mesa	5BL10943	1290 Berea Drive	1964	Noncontributing	Noncontributing
Table Mesa	5BL10944	1295 Berea Drive	1964	Noncontributing	Noncontributing
Table Mesa	5BL10945	1390 Ithaca Drive	1966	Noncontributing	Noncontributing
Table Mesa	5BL10946	1470 Judson Drive	1967	Noncontributing	Noncontributing
Table Mesa	5BL10947	2165 Table Mesa Drive	1966	Noncontributing	Noncontributing
Table Mesa	5BL10948	2220 Hillsdale Circle	1966	Noncontributing	Noncontributing
Table Mesa	5BL10949	2650 Vassar Drive	1963	Noncontributing	Noncontributing
Table Mesa	5BL10950	2695 Stephens Road	1963	Noncontributing	Noncontributing
Table Mesa	5BL10951	2765 Darley Avenue	1967	Noncontributing	Noncontributing
Table Mesa	5BL10952	2805 Lagrange Court	1966	Noncontributing	Noncontributing
Table Mesa	5BL10953	2825 Lagrange Court	1966	Noncontributing	Noncontributing

Subdivision	Site No.	Address and Property Name	Construction Date	Contributing to Local District	Contributing to National Register Historic District
Table Mesa	5BL10954	4317 Butler Circle	1966	Noncontributing	Noncontributing
Table Mesa	5BL10955	4380 Butler Circle	1965	Noncontributing	Noncontributing
Table Mesa	5BL10956	4395 Grinnell Avenue	1966	Noncontributing	Noncontributing
Table Mesa	5BL10957	4420 Ludlow Street	1967	Noncontributing	Noncontributing
Wagoner Manor	5BL10958	704 Brooklawn Drive	1955	Noncontributing	Noncontributing
Wagoner Manor	5BL10959	802 Brooklawn Drive	1955	Noncontributing	Noncontributing
Wagoner Manor	5BL10960	809 Brooklawn Drive	1956	Noncontributing	Noncontributing



Appendix B: Research Databases
Subdivision Filing Dates
Builders and Models Research Data
Housing Types by Subdivision
City Directory Records



Subdivision Filing Dates

Baseline

1st	July 7, 1959
2nd	February 1, 1960
3rd	July 20, 1960
4th	October 13, 1960
5th	March 1, 1961
6th	June 5, 1962

Edgewood

Original	September 3, 1958
1st	December 9, 1964
2nd	August 1, 1965

Flatirons Park

Original March 12, 1951

Highland Park

Original	July 21, 1952
1st	August 4, 1953
2nd	May 4, 1954
3rd	July 9, 1954
1±b	

4th

 5th
 July 31, 1956

 6th
 December 19, 1957

 6th Replat A
 February 6, 2006

 7th
 May 21, 1959

Interurban Park

Original November 18, 1909

Martin Acres

Original	June 2, 1954
1st	December 30, 1954
2nd	July 7, 1955

William Martin Homestead Addition

1st October 24, 1958 Replat Block A April 20, 1972

Park East

Original

Sunset Hill

Original	June 3, 1946
Replat A	August 1, 1978
Lot 28	June 11, 2004

Subdivision Filing Dates

Table Mesa

Original

1st

2nd

3rd April 15, 1968 4th March 6, 1969

Wagoner Manor

Original May 12, 1954

Baseline								
Builder	Model	Cost	Style	Square Footage	Bedroom/Bath	Garage	Special Features	Known Addresses
Keith Homes, Inc	Homes, \$15,000 Ranch 1,040		1,040	3 bedroom/1.5 bath	One Car Attached		700 33rd Street	
Highland Park Builders	Fairview							
Highland Park Builders	Highlander	\$13,500	Ranch	1,080		Carport		
Highland Park Builders	Westerner	\$14,500	Ranch	1,030	3 bedroom	Attached		
Highland Pa	ark							
Builder	er Model Cost Style Square Footage			Bedroom/Bath	Garage	Special Features	Known Addresses	
Turnpike Builders, Inc.	Arlington	\$11,250- \$11,450	Ranch	816	2 bedroom/1 bath	Carport (Optional)	Terrace-Barbecue pit	320 Colgate; 395 27th Street
Turnpike Builders, Inc.	Highlander	\$12,000- \$12,200	Ranch	960	2 or 3 bedroom/1 bath	None	A convertible room which could be a third bedroom, Formica Top Cabinets in Kitchen	345 28th Street
Turnpike Builders, Inc.	Coloradoan	\$13,200- \$13,500	Ranch	988	3 bedroom/1 bath	Carport or Garage	Kitchen Exhaust fan, Dishwasher, Garbage Disposal	2795 Regis Drive
Martin Acre	s							
Builder	Model	Cost	Cost Style Square Footage		Bedroom/Bath	Garage	Special Features	Known Addresses
Francis & Williams	1	\$16,900	Split level	1,150	3 bedroom/1.5 bath	One Car Attached	3375 Moorhea Avenue	
High Country Homes	Holiday	\$15,590	Tri- Level		3 bedroom/ 1.5 bath			

High Country Homes	Foothills 1200	\$14,895	Ranch		3 bedroom/ 2 bath	Attached	Full basement, Fireplace, Full paneled wall	305 42nd Street	
Melody Homes	2	Not listed	Ranch	1,204	5 bedroom/1 with 2 3/4 bath			3405 Moorhead Avenue	
Park East (same Meloc	dy Homes	models	as in Table	e Mesa)				
Builder	Model	Cost	Style	Square Footage	Bedroom/Bath	Garage	Special Features	Known Addresses	
Melody Homes	Mayfair 11		Ranch			Mahogany paneling, fireplace, patio			
Melody Homes	Prelude		Split Level		3 bedroom/2 bath	Two Car Attached	Laundry Room, Office area		
Melody Homes	Lyric		Split Level		3 bedroom	Two Car Attached			
Table Mesa	a (Same Mel	ody/High	Gate Ho	mes mode	ls as in Park East)				
Builder	Model	Cost	Style	Square Footage	Bedroom/Bath	Garage	Special Features	Known Addresses	
High Gate Homes	Alpine	\$17,000	Two- Level		3 bedroom	Attached	Basement, Fireplace		
High Gate Homes	Fairfield		Ranch		3 bedroom/ 1.75 bath	Two Car Attached	Basement, Breakfast Nook, Patio, Mahogany paneling		
High Gate Homes	New, Old Home		Two/ Three Story	1,728	4 bedroom/ 2.5 bath	Two Car Attached	Basement, Special Order House	1195 Ithaca Drive	
High Gate Homes	Devon		Cape Cod						

High Gate Homes	Beverly		Tri- Level					
High Gate Homes	Monterey		Three or Four Level					
Hudson Homes	Apollo		Bi- Level	1,540	3 bedroom/ 2 bath			
Hudson Homes	Explorer	\$16,500	Ranch		3 bedroom	Attached	15x15 family kitchen, includes range and oven	
Melody Homes	Prelude		Split Level		3 bedroom/ 2 bath	Two Car Attached	Laundry Room, Office area	
Melody Homes	Lyric		Split Level		3 bedroom	Two Car Attached		
Keith Homes, Inc.	Newport		Split Level			Attached		
Keith Homes, Inc.	Metropolita n		Tri- Level			Attached	Recreation Room	
Keith Homes, Inc.	Americana		Tri- Level			Attached	Traditional Entry	
Keith Homes, Inc.	Cambridge		Ranch			Attached		
Keith Homes, Inc	Lancaster		Ranch		3 bedroom/ 1.5 bath	One Car Attached		
Phillips Homes	Oklahoma		Bi- Level					
Phillips Homes	Alaska		Ranch					
Phillips Homes	lowa	\$22,200	Bi- Level	1,200	4 bedroom/ 3 bath	Two Car Attached		
Philips Homes	Colorado	\$16,750	Ranch		3 bedroom/ 1 bath	One Car Attached	Full Basement	

Wagoner M	Wagoner Manor											
Builder	Model	Cost	Style	Square Footage	Bedroom/Bath	Garage	Special Features	Known Addresses				
Wagoner Construction Company	Newport	\$15,750	Ranch		3 or 4 bedroom	One Car Attached						
Wagoner Construction Company	Montclair	\$15,995	Ranch		3 bedroom	One Car Attached	Den					
Wagoner Construction Company	Monterey	\$15,995	Ranch		3 bedroom		Den					

		Number within
Subdivision	Housing Type	Neighborhood
Baseline	Bi-Level	1
	Cross-Gabled	38
	Front-Gabled Contemporary	22
	Front-Gabled Duplex	5
	Hipped Roof	60
	L-Shaped Plan	11
	Outlier	2
	Side-Gabled	38
	Side-Gabled with Recessed Entrance	4
	Unknown	5
Edgewood	Altered or Demo	2
	Contemporary with angled roof	1
	Cross-Gabled	8
	Cross-Gable-On-Hip	5
	Cross-Hipped	20
	Front-Gable with flat roof extension	1
	Front-Gabled Contemporary	2
	Front-Gabled Narrow	2
	Hipped Roof	8
	Side Gable-On-Hip	2
	Side-Gabled with attached garage	85
	Side-Gabled with Cross-Gable with Bargeboard	1
	Side-Gabled without attached garage	13
	Split-Level	1
	Unknown	8
Flatirons Park	2-Story	4
Tiden Ons Tark	Altered or Demo	10
	Cross-Hipped Ranch	3
	Custom-Designed Originals	4
	Ranch with Cross-Gable	2
	Side-Gabled Ranch	2
	Split-Level	3
Highland Park	2-Story	7
Iligilialia Falk	Altered or Demo	54
	Bi-Level	4
	Cross-Gabled Ranch	90
	Cross-Hipped	56
	Front-Gabled Contemporary	1
	Front-Gabled Ranch	33
		1
	Gable-On-Hipped Ranch	116
	Hipped-Roof Ranch without attached garage	
	Hipped-Roof Ranch without attached garage	107
	Raised Ranch	12
	Side-Gabled Ranch with attached garage	109
	Side-Gabled Ranch without attached garage	62

		Number within
Subdivision	Housing Type	Neighborhood
	Split-Level	25
	Unknown	44
Interurban Park	1.5-Story Side-Gabled	3
	2-Story Cross-Gable	3
	Altered or Demo	27
	Bi-Level	2
	Colonial Revival	1
	Cross-Gabled Ranch	14
	Cross-Hipped	23
	Cross-Hipped Duplex	3
	Early Ranch	4
	Flat-Roof Ranch	2
	Front-Gable Ranch Contemporary	4
	Front-Gabled Ranch	2
	Gable-On-Hipped Ranch	2
	Hipped Ranch	18
	Minimal Traditional	1
	Modern Apartment Building	1
	Pre-War	2
	Pyramidal Hipped	9
	Shed-Roof Contemporary	3
	Side-Gabled Ranch	20
	Split-Level	10
	Unknown	7
Martin Acres	Altered or Demo	4
	Bi-Level Duplex	1
	Cross-Gable with Hipped Roof	20
	Cross-Gabled Ranch	51
	Cross-Gabled with 1.5 Story	14
	Cross-Hipped Ranch	57
	Front-Gable with garage-carport	26
	Gable-On-Hipped Ranch	0
	Hipped Ranch	187
	L-Shaped Cross-Gabled Ranch	55
	Side-Gabled 1.5 Story	24
	Side-Gabled Ranch	176
	Side-Gabled Ranch with Bargeboard Gable	65
	Side-Gabled Ranch with central, asymmetrical cross-g	8
	Side-gabled Ranch with Projecting Carport	6
	Split-Level	215
	Unknown	22
	Wide front-gabled roof	18
Park East	1.5 Story Side-Gabled	3
	2-Story	15
	Bi-Level	106

		Number within
Subdivision	Housing Type	Neighborhood
	Bi-Level with angled entrance	17
	Cross-Gabled	15
	Front-Gabled Ranch	8
	Gable-On-Hipped	8
	L-Shaped Cross-Gabled	20
	Outlier	2
	Side-Gabled Ranch	13
	Split-Level	77
	Unknown	5
Sunset Hills	1.5 Story NeoColonial Revival	1
	Altered or Demo	29
	Apartment Building	4
	Cross-Gabled Ranch	8
	Cross-Hipped	13
	Hipped	22
	Pyramidal Hipped with Cross-Gable	2
	Raised Front-Gabled Ranch	1
	Side-Gabled Minimal Tradiational	18
	Side-Gabled Ranch	15
	Split-Level	2
	Unknown	3
	Wide Front-Gabled Contemporary	1
Table Mesa	1.5 Story Cross-Gabled	12
	1.5 Story Cross-Gable with pent eave	3
	2-Story Contemporary	2
	2-Story Front-Gable	1
	2-Story with front porch	88
	2-Story with Front-Gabled Contemporary	1
	2-Story with Mansard Roof	6
	2-Story without porch	32
	Altered or Demo	81
	Bi-Level with Cross-Gabled Roof	41
	Bi-Level with Front-Gable	1
	Bi-Level with Gabled Entrance	7
	Bi-Level with Hipped Roof	87
	Bi-Level with Mansard Roof	7
	Bi-Level with Side-Gabled Roof	167
	Cross-Gable on Hipped Roof Ranch	3
	Cross-Gabled Ranch	202
	Cross-Hipped Ranch	10
	Custom-Designed Originals	1
	Flat-Roof Ranch	1
	Front-Gabled Ranch	35
		35
	Gable-on-Hip Ranch	
	Hipped Roof Ranch	95

		Number within
Subdivision	Housing Type	Neighborhood
	Raised Ranch	4
	Shed-Roof Contemporary	5
	Side-Gabled Ranch	157
	Split-Level	141
	Split-Level with Projecting 2-bay Upper Level	63
	Telescoping Shed-Roof	1
	Unknown	35
Wagoner Manor	Altered or Demo	8
	Cross-Hipped Ranch, the Montclair	12
	Side-Gabled Ranch, the Newport	5
	Split-Level	0
	Unknown	3

Temporary Number	Street	Address Number	1951 Resident	Owner	Company	Field	Occupation	1955 Resident	Owner	Company	Field	Occupation	1959 Resident	Owner	Company	Field	Occupation	1963 Resident	Owner
Baseline - 1	30th St		0 Not Listed		Unknown	Unknown	Unknown	Not Listed		Unknown	Unknown	Unknown	Not Listed		Unknown	Unknown	Unknown	Vacant	
Baseline - 2	37th St	71	5 Not Listed		Unknown	Unknown	Unknown	Not Listed		Unknown	Unknown	Unknown	Not Listed		Unknown	Unknown	Unknown	Richard H. and Berlie Lamm	N
Baseline - 3	32nd St	750	0 Not Listed		Unknown	Unknown	Unknown	Not Listed		Unknown	Unknown	Unknown	Not Listed		Unknown	Unknown	Unknown	Kenneth L. Anderson	Y
Baseline - 4	31st St	755	5 Not Listed		Unknown	Unknown	Unknown	Not Listed		Unknown	Unknown	Unknown	Not Listed		Unknown	Unknown	Unknown	John B. and Patricia L. Milton	Υ
Baseline - 5	31st St	785	5 Not Listed		Unknown	Unknown	Unknown	Not Listed		Unknown	Unknown	Unknown	Not Listed		Unknown	Unknown	Unknown	William C. and	Υ
Baseline - 6	37th St	968	5 Not Listed		Unknown	Unknown	Unknown	Not Listed		Unknown	Unknown	Unknown	Not Listed		Unknown	Unknown	Unknown	Judith E. Cummings Harvey L. and Frances M.	Υ
Baseline - 7	36th St	975	5 Not Listed		Unknown	Unknown	Unknown	Not Listed		Unknown	Unknown	Unknown	Not Listed		Unknown	Unknown	Unknown	Brewster Virgil Jr. and Sandra Fry	Y
													Debot F. and						
Edgewood - 1	Edgewood [Or 1980	0 Not Listed		Unknown	Unknown	Unknown	Not Listed		Unknown	Unknown	Unknown	Robert E. and Eileen J. Fisher	N	Northern Woolens Co	Sales/Retail	Employee	Vera C. Bird	Υ
Edgewood - 10	21st St	292	1 Not Listed		Unknown	Unknown	Unknown	Not Listed		Unknown	Unknown	Unknown	Orin A. and Helen M. Weichel	Y	TelCo (Mountain State Telephone & Telegraph Company)	Communications	District Manager	Orin A. Weichel	Y
Edgewood - 11	20th St	2990	0 Not Listed		Unknown	Unknown	Unknown	Not Listed		Unknown	Unknown	Unknown	Rev Allan H. and Janet L. Swan	Y	First Presbyterian Church	Religious	Assistant Pastor	Clyde G. and Flossie V. Hurst	Υ
Edgewood - 2	20th St	281	1 Not Listed		Unknown	Unknown	Unknown	Not Listed		Unknown	Unknown	Unknown	Not Listed		Unknown	Unknown	Unknown	Robert B. and Katherine F. Rhode	Y
Edgewood - 4	Edgewood [Or 224	7 Not Listed		Unknown	Unknown	Unknown	Not Listed		Unknown	Unknown	Unknown	Not Listed		Unknown	Unknown	Unknown	Fred J. and Carmen A. Thone	Y
Edgewood - 6	19th St	2840	0 Not Listed		Unknown	Unknown	Unknown	Not Listed		Unknown	Unknown	Unknown	Robert W. and Delma R. Elgin	Y	Post Office/Diana Shops	Government;Retail/Sal es	Carrier/Credit Manager	John F. and Weslyn Austin	Υ
Edgewood - 7	21st St	2840	0 Not Listed		Unknown	Unknown	Unknown	Not Listed		Unknown	Unknown	Unknown	Stanley J. and Mary A. Hansen	Υ	Log Corner Service Station	Automotove/Sales	Unknown	Harold B. Christensen	Υ
Edgewood - 8	21st St	284 ⁻	1 Not Listed		Unknown	Unknown	Unknown	Not Listed		Unknown	Unknown	Unknown	Clarence H. Jr and Mary A. Wood	Y	University of Colorado	Student	Student	Roy M. and Lilley I. Pauge	Y
Flatirons Park - 1	Christmas T		5 Not Listed		Unknown	Unknown	Unknown	Not Listed		Unknown	Unknown	Unknown	Donald A. and	Υ	Audrey Brothers	Sales/Retail	Salesman	Donald A. and	Υ
Flatirons Park - 2	Christmas T	ree 425	5 Not Listed		Unknown	Unknown	Unknown	Not Listed		Unknown	Unknown	Unknown	Margery B. Poulton Not Listed		Unknown	Unknown	Unknown	Margery B. Poulton Jack T. and Jane F. Thompson	Υ
Flatirons Park - 3	Circle Dr.	850	0 Not Listed		Unknown	Unknown	Unknown	Theo E. Howe	Υ	Unknown	Unknown	Unknown	Joseph B. and Irene Taylor	Y	Sunstrand Aviation	Transportation/Sales	Buyer	Irene M. (widow of Joseph B.) Taylor	Υ
Flatirons Park - 4	Circle Dr	825	Not Listed		Unknown	Unknown	Unknown	Not Listed		Unknown	Unknown	Unknown	John O. and Edna M. Nelson	Y	University of Colorado	Education	Assistant Professor	John O. and Edna M. Nelson	Υ
Flatirons Park - 5	Willow Broo		Not Listed		Unknown	Unknown	Unknown	Not Listed		Unknown	Unknown	Unknown	Not Listed		Unknown	Unknown	Unknown	Milo C. and Kathryn R. Morgan	Y
Highland Park - 1	Stanford Av		Not Listed		Unknown	Unknown	Unknown	Not Listed		Unknown	Unknown	Unknown	Not Listed		Unknown	Unknown	Unknown	John and Viola Vap Newell W. and Mary	Υ
Highland Park - 10	Kenwood D	2475	Not Listed		Unknown	Unknown	Unknown	Not Listed		Unknown	Unknown	Unknown	Not Listed Freda L. Klemme		Unknown	Unknown	Unknown	K. Amadon	Υ
Highland Park - 11	Dartmouth A	Ave 2590	0 Not Listed		Unknown	Unknown	Unknown	Not Listed		Unknown	Unknown	Unknown	(widow of Claude C.)	Y	Unknown	Unknown	Unknown	Freda L. Kiemme	Y
Highland Park - 12	Stanford Av	e 2710	0 Not Listed		Unknown	Unknown	Unknown	Not Listed		Unknown	Unknown	Unknown	Not Listed		Unknown	Unknown	Unknown	Eugene F. and Charollette Irey	Y
Highland Park - 13	Dover Dr	3190	0 Not Listed		Unknown	Unknown	Unknown	Not Listed		Unknown	Unknown	Unknown	William A. and Virginia O. Braddock	Υ	University of Colorado	Education	Instructor	William A. and Virginia O. Braddock	Υ
Highland Park - 2	Regis Dr	2795	5 Not Listed		Unknown	Unknown	Unknown	Not Listed		Unknown	Unknown	Unknown	Not Listed		Unknown	Unknown	Unknown	Lu-Gene Homes	
Highland Park - 3	Colgate Ave	320	0 Not Listed		Unknown	Unknown	Unknown	Not Listed		Unknown	Unknown	Unknown	Robert V. Jr and Darlene Lord	Υ	Western Labys Inc	Science/Research	Employee	Robert V. Jr Lord	Υ
Highland Park - 4	28th St	345	5 Not Listed		Unknown	Unknown	Unknown	George O. and Edna A. Elzi	Y	Dow Chemical Company	Science/Research	Employee	George O. and Edna A Elzi	Y	Dow Chemical Company	Science/Research	Employee	George O. Elzi	Υ

City Directory Records

Temporary Number	Street	Address Number	Company	Field	Occupation	1967 Resident	Owner	Company	Field	Occupation
						James and Ann		Jefferson- IBM; Handerhorn-	Science/Research;	Jefferson-
Baseline - 1	30th St	710	Unknown	Unknown	Unknown	Jefferson; John				Engineer; Handerhorn-
						Handerhorn; Vacant		Kenney Shoes	Sales/Retail	Salesman
Baseline - 2	37th St	715	Furrs Cafeteria	Restaurant	Manager	Ed R. and Ann J. Brunner	N	Boulder Denver Bus	Transportation	Ticket Agent
						Chester L. and				
Baseline - 3	32nd St	750	Unknown	Unknown	Unknown	Darlene R. Anderson	Y	Neveu's Paint & Glass	Other	Glazier
Baseline - 4	31st St	755	National Bureau of Standards	Science/Research	Electrical Engineer	Blanche L. Howard	Y	Unknown	Unknown	Unknown
Baseline - 5	31st St	785	City Outlet Center	Retail/Sales	Manager	David R. and Linda L. West	N	University of Colorado	Education; Security	Policeman
Baseline - 6	37th St	965	Vibrated Concrete	Building/Construction	Employee	Hugh D. (Theresa J.) Nitchols	N	Mach Renalde Crockett & Kelly Bits Spurs	Sales/Retail	Employee
Baseline - 7	36th St	975	Idealite	Building/Construction	Silo Tender	Not Listed		Unknown	Unknown	Unknown
						Mario O. C. H.D. W.				
Edgewood - 1	Edgewood Dr	1980	Boulder School District	Education	Teacher	Vera C. (wid R. W.)Bird	Υ	Unknown	Education	Teacher
Edgewood - 10	21st St	2921	TelCo (Mountain State Telephone & Telegraph	Communications	District	Orin A. and Helen	Υ	n/a	n/a	Retired
			Company)		Manager	M. Weichel				
Edgewood - 11	20th St	2990	Unknown	Unknown	Unknown	Clyde G. and Flossie V. Hurst	Y	Baseline Service	Automotive/Sales	Attendant
					Associate	Robert B. and				Associate
Edgewood - 2	20th St	2811	University of Colorado	Education	Professor	Katherine F. Rhode	Y	University of Colorado	Education	Professor
Edgewood - 4	Edgewood Dr	2247	Bank of Lafayette and Bank of	Banking	V. President	Fred J. and Carmen	Υ	First National Bank	Banking	President
	Lugomood D.		Louisville			C. Thone	·	. not read national barne		
Edgewood - 6	19th St	2840	Bolind Company	Arts/Entertainment	Production Manager	John F. and Weslyn J. Austin	Y	Bolind Inc	Arts/Entertainment	Production Manager
Edgewood - 7	21st St	2840	Unknown	Unknown	Unknown	Helen M. (widow of Ellsworth) Hunt	Y	n/a	n/a	Retired
Edgewood - 8	21st St	2841	Unknown	Unknown	Unknown	Roy M. and Lillie I. Paugh	Υ	n/a	n/a	Retired
	01 1 1 7								0.1. (0.1.)	
Flatirons Park - 1	Christmas Tree	415	Autrey Brothers	Retail/Sales	Salesman	Donald A., Margery B. and Don Jr Poulton	Y	Don Sr- Autrey Brothers; Don Jr- Car Parts	Sales/Retail; Automotive	Don Sr- Salesman; Don Jr- Driver
Flatirons Park - 2	Christmas Tree	425	Bonded Business Services, Ltd.	Other	President	Byron W. and Ann M. Beebe	Υ	Unknown	Science/Research	Geologist
Flatirons Park - 3	Circle Dr.	950	University of Colorado	Restaurant	Food Service	Friedrick R. and	Υ	IBM	Science/Research	Engineer
			-		Manager Assistant	Gisela E. Hertrich John O. and Edna				-
Flatirons Park - 4	Circle Dr	825	University of Colorado	Education	Professor	M. Nelson	Υ	University of Colorado	Education	Professor
Flatirons Park - 5	Willow Brook	870	Denver National Life	Insurance	President	William L. and	Υ	Newcomer & Douglass	Lawyer	Lawyer
	Rd		Insurance Company			Virginia L. Paddock				
					Building	Irving H. Jr and Ann				
Highland Park - 1	Stanford Ave	2605	Unknown	Building/Construction	Contractor	Blifford	Y	NCAR	Science/Research	Scientist
Highland Park - 10	Kenwood Dr	2475	County Health Department	Janitorial	Sanitarian	Newell W. and Mary K. Amadon	Y	University of Colorado	Janitorial	Sanitorian
Highland Park - 11	Dartmouth Ave	2590	Unknown	Unknown	Unknown	Anna C. Klemme	Y	Unknown	Unknown	Unknown
Highland Park - 12	Stanford Ave	2710	University of Colorado	Education	Instructor	Eugene F. and Charolette Irey	Y	University of Colorado	Education	Associate Professor
Highland Park - 13	Dover Dr	3190	University of Colorado	Education	Assistant Professor	William A. and Virginia O. Braddock	Y	University of Colorado	Education	Associate Professor
Highland Park - 2	Regis Dr	2795	Lu-Gene Homes (Eugene R. Cline- general contractor; 2795 Regis)	Building/Construction	Contractor	Lawrence and Helen Caldwell	N	n/a	n/a	Retired
Highland Park - 3	Colgate Ave	320	R. V. Lord & Associates, Inc	Consulting/Engineering	President; Secretary	Jerry G. and Janice	N	Automatic Catering	Automotive	Salesman
			(Consulting/Engineers)		Treasurer	R. Fulton Edna A. (wid				
Highland Park - 4	28th St	345	Dow Chemical Company	Science/Research	Employee	George) Elzi	Υ	National Western Insurance	Insurance	Agent

Temporary Number	Street	Address Number	1951 Resident	Owner	Company	Field	Occupation	1955 Resident	Owner	Company	Field	Occupation	1959 Resident	Owner	Company	Field	Occupation	1963 Resident	Owner
Highland Park - 5	30th St		Not Listed		Unknown	Unknown	Unknown	Richard S. and Caryl N. Derryberry	Υ	Colorado Insurance Group	Insurance	Department Manager	Louis A. and Betty A. Mosley	N	Keith's Homes	Building/Construction	Building Contractor	Eleanor Anderson	Y
Highland Park - 6	Bates Ave	375	Not Listed		Unknown	Unknown	Unknown	Not Listed		Unknown	Unknown	Unknown	Tony E. and Jean B.	Υ	University of Colorado	Education	Professor	Tony E. and Jean B.	Υ
· ···g································		1						David D. and		National Bureau of			Jones Earl F. and Nellie F.					Jones Earl F. and Nellie F.	
Highland Park - 7	27th St	395	Not Listed		Unknown	Unknown	Unknown	Marion J. Rabb	N	Standards	Science/Research	Employee	Rowe	Y	Boulder County Abstracts	Government	Office Worker	Rowe	Y
Highland Park - 8	Lashley Lane	464	Not Listed		Unknown	Unknown	Unknown	Not Listed		Unknown	Unknown	Unknown	Not Listed		Unknown	Unknown	Unknown	Marlyn and Kathryn	γ
riigilialid Falk - 0	Lasilley Laile	404	Not Listed		OTIKTIOWIT	OTIKTIOWIT	Olikilowii	Not Listed		OTIKTIOWIT	OTIKTIOWIT	OTIKTIOWIT	Not Listed		OTIKTIOWIT	OTIKTIOWIT	OTIKTIOWIT	Rieks	'
Highland Park - 9	Kohler Dr	2180	Not Listed		Unknown	Unknown	Unknown	Not Listed		Unknown	Unknown	Unknown	Not Listed		Unknown	Unknown	Unknown	Daniel F. and Pamella E. Shea	Y
			Donald W. and		Hammer	Building/Constr	Secretary	Harry A. and		University of			Colman, Edward C.					Thomas and Betty	
Interurban Park - 12	Columbine Av	re 2147		Y	Construction	uction	Treasurer	Anna L. Lee	N	Colorado	Student	Student	and Mildred L.	N	Flatirons Texaco	Sales/Retail	Attendant	Eldridge	N
Interurban Park - 12	Columbine Av	re 2149	John and Nell	Y	Unknown	Unknown	Unknown	John M. and Nell	Y	Carlson Realty	Realty/Construction	Salesman	Bircher, John M.	Y	Carlson Realty	Building/Construction	Salesman	Vacant	
			Under					Bircher Allan B. Jr and			, , , , , , , , , , , , , , , , , , , ,		Allan B. Jr and			3		Raymond and Zella	
Interurban Park - 13	Columbine Av	re 2220	Construction		n/a	n/a	n/a	Mildred F. Rogers	Υ	Unknown	Science/Research	Engineer	Mildred F. Rogers	Y	US Bureau of Public Roads	Transportation	Civil Engineer	Taylor	Y
Interurban Park - 14	Columbine Av	re 2231	R. J. and Faye I. Strong	N	Unknown	Sales/Retail	Salesman	Ortho E. and Ida M. Megli	Υ	University of Colorado	Janitorial	Janitor	Ortho E. and Ida M. Megli	Υ	University of Colorado	Janitorial	Custodian	Ortha E. Megli	Υ
Interurban Park - 2	20th St	350	Not Listed		Unknown	Unknown	Unknown	Not Listed		Unknown	Unknown	Unknown	Earl F. and Mary E.	Υ	Smith's Karmelkorn Shop	Retail/Sales	Owner	Earl F. and Betty E.	Υ
			John R. and		Boulder Daily	Newspaper/Prin	Binding	John R. and		Boulder			Smith John R. and		Boulder Publishing			Smith	
Interurban Park - 5	Bluebell Ave	1770	Kathleen	Y				Kathleen	Υ	Publishing Commercial	Newspaper/Printing	Manager		Υ	Commercial Printing	Newspaper/Printing	Manager	John R. Paddock	Υ
			Paddock		Camera	ting	Foreman	Paddock		Printing Department			Kathleen Paddock		Department				
Interurban Park - 6	King Ave	1805	Not Listed		Unknown	Unknown	Unknown	Not Listed		Unknown	Unknown	Unknown	Not Listed		Unknown	Unknown	Unknown	Not Listed	
Interurban Park - 7	Bluebell Ave	1860	Not Listed		Unknown	Unknown	Unknown	Vacant		n/a	n/a	n/a	Howard E. and Ruth C. Bussey	Υ	National Bureau of Standards	Science/Research	Physicist	Howard E. and Ruth C. Bussey	Y
Interurban Park - 8	Mariposa Ave	2032	Not Listed		Unknown	Unknown	Unknown	Marshall R. and Edith W. Coon	Υ	National Bureau of Standards	Science/Research	Engineer	Marshall R. and Edith W. Coon	Υ	National Bureau of Standards	Science/Research	Electronic Engineer	R. Marshall and Edith W. Coon	Υ
Internal or Body O	Danalina Dd	2440	Caroll and Vivian	Y	A result Marker	At	Deinter	Carroll M. and	· ·	Arnold Brothers	A	Deinter	Carroll M. and			A		Carroll and Vivian	Y
Interurban Park - 9	Baseline Rd	2110	Carlson	Y	Arnold Motor	Automotive	Painter	Vivian R. Carlson	Y	Motor Company	Automotive	Painter	Vivian R. Carlson	Y	Arnold Brothers	Automotive	Body Man	Carlson	Y
													Joseph D. and				Purchasing	Joseph D. and	
Martin Acres - 1	42nd St	305	Not Listed		Unknown	Unknown	Unknown	Not Listed		Unknown	Unknown	Unknown	Celeste P. Woodley	Υ	City of Boulder	Government	Agent	Celeste P. Woodley	Υ
Martin Arras 40	10-104		NI-41 i-4- d		I lada acces	I la la acces	I la la acces	Nint Linto d		Halanassa	I later acces	I lala acces	Richard D. and	v	USAF	0		William and Lillian	Y
Martin Acres - 10	42nd St	605	Not Listed		Unknown	Unknown	Unknown	Not Listed		Unknown	Unknown	Unknown	Margaret E. Hayes	Y	USAF	Government	Unknown	Pohorilak	Y
Martin Acres - 11	41st St	610	Not Listed		Unknown	Unknown	Unknown	Not Listed		Unknown	Unknown	Unknown	Vacant		n/a	n/a	n/a	Harold F. and Betty J. Telleen	Y
Martin Acres - 12	45th St	730	Not Listed		Unknown	Unknown	Unknown	Not Listed		Unknown	Unknown	Unknown	Wallace T. and Christine P. Miller	Υ	Unknown	Science/Research	Hydraulic Engineer	LaVon C. and Helen E. Steele	Υ
Martin Acres - 13	Berkley Ave	3625	Not Listed		Unknown	Unknown	Unknown	Not Listed		Unknown	Unknown	Unknown	Not Listed		Unknown	Unknown	Unknown	Gene and Ramona Stafford	N
Martin Acres - 14	Fuller Ct	3992	Not Listed		Unknown	Unknown	Unknown	Not Listed		Unknown	Unknown	Unknown	Not Listed		Unknown	Unknown	Unknown	John E. and	Υ
													Paul W. and					Barbara A. Reed Paul W. and	
Martin Acres - 16	Martin Dr	4550	Not Listed		Unknown	Unknown	Unknown	Not Listed		Unknown	Unknown	Unknown	Jeanette M. Franklund	Y	2245 Broadway	Medical/Health	Dentist	Jeanette M. Franklund	Υ
Martin Acres - 17	Ingram Ct	4658	Not Listed		Unknown	Unknown	Unknown	Not Listed		Unknown	Unknown	Unknown	Not Listed		Unknown	Unknown	Unknown	Vacant	
Martin Arras O	444- 04	245	NI-41 i-4- d		I lada acces	I la la acces	I la la acces	Nint Linto d		Halanassa	I later acces	I lala acces	Charles H. and A.	v	Davillaman	Other (had a miss)	0	Charles H. and A.	Υ
Martin Acres - 2	44th St	345	Not Listed		Unknown	Unknown	Unknown	Not Listed		Unknown	Unknown	Unknown	Merle Frierson	Y	Ray Harper	Other (hod carrier)	Carrier	Merle Frierson	Y
Martin Acres - 5	40th St	465	Not Listed		Unknown	Unknown	Unknown	Not Listed		Unknown	Unknown	Unknown	W. Glen and Velda L. Ambos	Υ	USAF	Government	Employee	Delbert and Betty J. Walker	Y
Martin Acres - 6	44th St	470	Not Listed		Unknown	Unknown	Unknown	Not Listed		Unknown	Unknown	Unknown	Clarence L. and Georgellen H.	Υ	Dow Chemical Company	Science/Research	Physicist	Clarence L. and Georgelton H.	Υ
							2						Schuske		- The Charles of the Company	230000000000000000000000000000000000000	, 5.5101	Schuske	-
Martin Acres - 7	43rd St	525	Not Listed		Unknown	Unknown	Unknown	Not Listed		Unknown	Unknown	Unknown	Not Listed		Unknown	Unknown	Unknown	Luther M. and Nancy J. Cress	Y
Martin Acres - 9	43rd St	555	Not Listed		Unknown	Unknown	Unknown	Not Listed		Unknown	Unknown	Unknown	Not Listed		Unknown	Unknown	Unknown	Walter J. and Irene V. Zink	Υ
Park East - 1	Morgan Dr	735	Not Listed		Unknown	Unknown	Unknown	Not Listed		Unknown	Unknown	Unknown	Not Listed		Unknown	Unknown	Unknown	Not Listed	
Park East - 10	E. Aurora Ave		Not Listed		Unknown	Unknown	Unknown	Not Listed		Unknown	Unknown	Unknown	Not Listed		Unknown	Unknown	Unknown	Not Listed	
2000 10		1.00	51 2.0104			2							3. 2.0.00				3		

Temporary Number	Street	Address Number	Company	Field	Occupation	1967 Resident	Owner	Company	Field	Occupation
Highland Park - 5	30th St	365	Unknown	Education	Teacher	Not Listed		Unknown	Unknown	Unknown
Highland Park - 6	Bates Ave	375	University of Colorado	Education	Associate Professor	Tony E. and Imogene B. Jones	Υ	University of Colorado	Education	Associate Professor
Highland Park - 7	27th St	395	Boulder County Abstracts of Title	Government	Title Officer	Earl F. and Nellie F. Rowe	Υ	Transamerica Title Insurance Company of Colorado	Government	Title Officer
Highland Park - 8	Lashley Lane	464	Watts Hardy; Tel Co	Transportation; Communications/Office	Driver; Office	Eugene M. and Doreen M. Mitchell	Y	University of Colorado	Janitorial	Electrician
Highland Park - 9	Kohler Dr	2180	Electronics Company	Retail/Sales	President	Daniel F. and Pamella E. Shea	Υ	Electronics Co	Sales/Retail	President
Interurban Park - 12	Columbine Ave	2147	Denver Rio Grande	Transportation	Clerk	Elmer J. Dustin	N	Unknown	Unknown	Unknown
Interurban Park - 12	Columbine Ave	2149	Unknown	Unknown	Unknown	William A. and Nancy M. Saeger	N	Trainee Wards	Other	Manager
Interurban Park - 13	Columbine Ave	2220	Flatirons School	Janitorial	Custodian	Raymond and Zella R. Taylor	Υ	Flatirons School	Janitorial	Custodian
Interurban Park - 14	Columbine Ave	2231	University of Colorado	Janitorial	Custodian	Ortho E. and Ida M. Megli	Y	University of Colorado	Education; Security	Library Guard
Interurban Park - 2	20th St	350	Mercantile Bank	Banking	Teller	Earl F. and Mary E. Smith	Υ	Mercantile Bank	Banking	Teller
Interurban Park - 5	Bluebell Ave	1770	Boulder Publishing Commercial Printing	Newspaper/Printing	Manager	John R. (Judith and Kathleen-Students)	Y	Boulder Publishing Commercial Printing Department; University of	Newspaper/Printing;	Manager;
Interurben Derk 6	King Ava	1005	Department	Linknour	Linkagum	Paddock Not Listed		Colorado	Student Unknown	Students
Interurban Park - 6 Interurban Park - 7	King Ave Bluebell Ave		Unknown National Bureau of Standards	Unknown Science/Research	Unknown Physicist	Not Listed Howard E. and Ruth C. Bussey	Υ	Unknown National Bureau of Standards	Science/Research	Unknown Physicist
Interurban Park - 8	Mariposa Ave	2032	National Bureau of Standards	Science/Research	Engineer	George F. and Irma P. Walters	Υ	Foothills School	Education	Teacher
Interurban Park - 9	Baseline Rd	2110	Arnold Brothers Motors	Automotive	Body man	Carroll M. and	Υ	Arnold Brothers Motor	Automotive	Body man
						Vivian Carlson		Company		
Martin Acres - 1	42nd St	305	City Budget and Personnel	Government	Director	Walter Babuszczak	N	Unknown	Unknown	Unknown
Martin Acres - 10	42nd St	605	City Police; University of Colorado	Government;Secretarial	Police Officer; Office Secretary	William and Lillian Pohorilak	Y	Boulder Police Department	Government; Security	Lieutenant
Martin Acres - 11	41st St	610	Magic Cleaners	Retail/Sales	Employee	Harold F. and Betty J. Telleen	Y	Magic Cleaners (Lafayette)	Sales/Retail	Owner
Martin Acres - 12	45th St	730	Lite Craft Neon Inc	Retail/Sales	President- Treasurer	LaVon C. and Helen E. Steele	Υ	Lite Craft Neon, Inc	Sales/Retail	President- Treasurer
Martin Acres - 13	Berkley Ave	3625	Unknown	Medical/Health	Dentist	Vacant		n/a	n/a	n/a
Martin Acres - 14	Fuller Ct	3992	Martin Company	Science/Research	Engineer	John E. and Barbara A. Reed	Y	Martin Co	Science/Research	Engineer
Martin Acres - 16	Martin Dr	4550	Unknown	Unknown	Dentist	Merrill C. and Mary L. Amsbury	Y	Dow Chem	Science/Research	Tech
Martin Acres - 17	Ingram Ct	4658	Unknown	Unknown	Unknown	Claude E. And Jean D. Barlett	Υ	Safeway	Sales/Retail	Checker
		345	Deco Electronics	Janitorial	Maintenance	Charles H. and A. Merle Frierson	Y	Deco Electronics; National Medical Association	Janitorial; Medical/Health	Maintenance man; Manager
Martin Acres - 2	44th St					Delbert V. and Berry	Υ	Johnson Publishing	Newspaper/Printing;	Foreman
	44th St 40th St		Johnson Publishing	Newspaper/Printing	Pressman	J. Walker	•		Student	
Martin Acres - 5		465	Johnson Publishing Don Chem (sic)	Newspaper/Printing Science/Research	Pressman Physicist	J. Walker Gordon A. and Georgellen H. Smith	Y	Lashley Persons	Student Sales/Retail	Salesman
Martin Acres - 5	40th St	465 470				Gordon A. and			Student	
Martin Acres - 2 Martin Acres - 5 Martin Acres - 6 Martin Acres - 7 Martin Acres - 9	40th St 44th St	465 470 525	Don Chem (sic)	Science/Research	Physicist	Georgellen H. Smith Luther M. and	Y	Lashley Persons	Sales/Retail Education	Salesman
Martin Acres - 5 Martin Acres - 6 Martin Acres - 7	40th St 44th St 43rd St	465 470 525 555	Don Chem (sic) Fairview High School	Science/Research Education	Physicist Teacher	Gordon A. and Georgellen H. Smith Luther M. and Nancy J. Cress Vernon L. and	Y	Lashley Persons Fairview High School	Sales/Retail Education	Salesman Teacher

		Address			_					I_	<u></u>	<u>.</u>							
Temporary Number	Street	Number	1951 Resident	Owner	Company	Field	Occupation	1955 Resident	Owner	Company	Field	Occupation	1959 Resident	Owner	Company	Field	Occupation	1963 Resident	Owner
Park East - 11	Evans Dr	4280	Not Listed		Unknown	Unknown	Unknown	Not Listed		Unknown	Unknown	Unknown	Not Listed		Unknown	Unknown	Unknown	Not Listed	
Park East - 12	Eaton Ct	4281	Not Listed		Unknown	Unknown	Unknown	Not Listed		Unknown	Unknown	Unknown	Not Listed		Unknown	Unknown	Unknown	Not Listed	1
Park East - 13	Talbot Dr		Not Listed		Unknown	Unknown	Unknown	Not Listed		Unknown	Unknown	Unknown	Not Listed		Unknown	Unknown	Unknown	Not Listed	
Park East - 2	Gilpin Dr		Not Listed		Unknown	Unknown	Unknown	Not Listed		Unknown	Unknown	Unknown	Not Listed		Unknown	Unknown	Unknown	Not Listed	1
	Orman Dr		Not Listed		Unknown	Unknown	Unknown	Not Listed		Unknown	Unknown	Unknown	Not Listed		Unknown	Unknown	Unknown	Not Listed	—
Park East - 4	Inca Pkwy	845	Not Listed		Unknown	Unknown	Unknown	Not Listed		Unknown	Unknown	Unknown	Not Listed		Unknown	Unknown	Unknown	Not Listed	\vdash
Park East - 5	Inca Pkwy	851	Not Listed		Unknown	Unknown	Unknown	Not Listed		Unknown	Unknown	Unknown	Not Listed		Unknown	Unknown	Unknown	Not Listed	
Park East - 7	Morgan Dr	990	Not Listed		Unknown	Unknown	Unknown	Not Listed		Unknown	Unknown	Unknown	Not Listed		Unknown	Unknown	Unknown	Not Listed	
	Gilpin Dr		Not Listed		Unknown	Unknown	Unknown	Not Listed		Unknown	Unknown	Unknown	Not Listed		Unknown	Unknown	Unknown	Not Listed	
Park East - 9	Gilpin Dr	4145	Not Listed		Unknown	Unknown	Unknown	Not Listed		Unknown	Unknown	Unknown	Not Listed		Unknown	Unknown	Unknown	Not Listed	
													Olen G. and					Adolph and Evelyn	
Sunset Hills - 2	Alpine North S	5t 1500	Not Listed		Unknown	Unknown	Unknown	Not Listed		Unknown	Unknown	Unknown	Margaret J. Savage	Y	Unknown	Unknown	Unknown	Burda	Y
Sunset Hills - 3	Sunset Blvd	1505	LeMoyne J. and Marie J. Uerling	Υ	Freight-Line Company	Transportation	Employee	LeMoyne J. and Marie J. Uerling	Υ	Freight-Line Company	Transportation	President	Martin B. and Mary L. Miles	Υ	Unknown	Unknown	Physicist	Mary L. (widow of Martin B.) Miles	Y
0	0 DI	4500	No. 11 Control					Leonard J. and		Boulder County		Business	Leonard J. and Alice		0 11	AA - 12 17/1 17/1	Business	Dale N. and Alice O.	1
Sunset Hills - 4	Sunset Blvd	1526	Not Listed		Unknown	Unknown	Unknown	Alice G. Cushing	Y	Hospital	Medical/Health	Manager	C. Cushing	Y	County Hospital	Medical/Health	Manager	Robertson	Y
Current Hills 5	North Ct	1547	Notlisted		Linkagus	Linknoum	Linknown	John G. and Lois	Υ	Boulder Dental	Caianas/Dagaarah	Employee	John G. and Lois L.	V	Davider Dental Laboratory	Madical/Llookb	Employee	John C. McDanald	Y
Sunset Hills - 5	North St	1547	Not Listed		Unknown	Unknown	Unknown	L. McDonald	Ť	Laboratory	Science/Research	Employee	McDonald	Y	Boulder Dental Laboratory	Medical/Health	Employee	John G. McDonald	
Sunset Hills - 6	North St	1584	Vacant		n/a	n/a	n/a	Vacant		n/a	n/a	n/a	Vacant		n/a	n/a	n/a	Duane B. and Joanne F. Schneider	N
Sunset Hills - 7	Alpine Ave	1840	Not Listed		Unknown	Unknown	Unknown	Not Listed		Unknown	Unknown	Unknown	Not Listed		Unknown	Unknown	Unknown	Beth Griffith, Vacant, Edith C. Tatnall, Vacant	N
Table Mesa - 10	Judson Dr	1110	Not Listed		Unknown	Unknown	Unknown	Not Listed		Unknown	Unknown	Unknown	Not Listed		Unknown	Unknown	Unknown	Not Listed	
Table Mesa - 12	Ithaca Dr	1195	Not Listed		Unknown	Unknown	Unknown	Not Listed		Unknown	Unknown	Unknown	Not Listed		Unknown	Unknown	Unknown	Not Listed	
Table Mesa - 14	Fairfield Dr	1240	Not Listed		Unknown	Unknown	Unknown	Not Listed		Unknown	Unknown	Unknown	Not Listed		Unknown	Unknown	Unknown	Under Construction	
Table Mesa - 15	Berea Dr	1290	Not Listed		Unknown	Unknown	Unknown	Not Listed		Unknown	Unknown	Unknown	Not Listed		Unknown	Unknown	Unknown	Not Listed	
Table Mesa - 16	Berea Dr	1295	Not Listed		Unknown	Unknown	Unknown	Not Listed		Unknown	Unknown	Unknown	Not Listed		Unknown	Unknown	Unknown	Not Listed	
Table Mesa - 17	Ithaca Dr		Not Listed		Unknown	Unknown	Unknown	Not Listed		Unknown	Unknown	Unknown	Not Listed		Unknown	Unknown	Unknown	Not Listed	
-	Judson Dr		Not Listed			Unknown	Unknown	Not Listed		Unknown	Unknown	Unknown	Not Listed		Unknown	Unknown	Unknown	Not Listed	
Table Mesa - 19 Table Mesa - 2	Table Mesa Di Vassar Dr		Not Listed Not Listed		Unknown Unknown	Unknown Unknown	Unknown Unknown	Not Listed Not Listed		Unknown Unknown	Unknown	Unknown	Not Listed Not Listed		Unknown Unknown	Unknown	Unknown	Not Listed Vacant	
Table Mesa - 21	Hillsdale Cr	+	Not Listed			Unknown	Unknown	Not Listed		Unknown	Unknown	Unknown	Not Listed		Unknown	Unknown	Unknown	Not Listed	
Table Mesa - 22	Vassar Dr	+	Not Listed		Unknown	Unknown	Unknown	Not Listed		Unknown	Unknown	Unknown	Not Listed		Unknown	Unknown	Unknown	Not Listed	
Table Mesa - 24	Stephens Rd	+	Not Listed		Unknown	Unknown	Unknown	Not Listed		Unknown	Unknown	Unknown	Not Listed		Unknown	Unknown	Unknown	Vacant	
	-	_	Not Listed		Unknown	Unknown		Not Listed							Unknown	Unknown	Unknown		\vdash
Table Mesa - 26	La Grange Cr						Unknown			Unknown	Unknown	Unknown	Not Listed					Not Listed	
Table Mesa - 27	La Grange Ct		Not Listed		Unknown	Unknown	Unknown	Not Listed		Unknown	Unknown	Unknown	Not Listed		Unknown	Unknown	Unknown	Not Listed	\vdash
Table Mesa - 3	Table Mesa D		Not Listed		Unknown	Unknown	Unknown	Not Listed		Unknown	Unknown	Unknown	Not Listed		Unknown	Unknown	Unknown	Not Listed	
Table Mesa - 30	Butler Cr	4317	Not Listed		Unknown	Unknown	Unknown	Not Listed		Unknown	Unknown	Unknown	Not Listed		Unknown	Unknown	Unknown	Not Listed	├
	Butler Cr		Not Listed			Unknown	Unknown	Not Listed		Unknown	Unknown	Unknown	Not Listed		Unknown	Unknown	Unknown	Not Listed	
	Grinnell Ave		Not Listed		Unknown	Unknown	Unknown	Not Listed		Unknown	Unknown	Unknown	Not Listed		Unknown	Unknown	Unknown	Not Listed	
Table Mesa - 33	Ludlow St	4420	Not Listed		Unknown	Unknown	Unknown	Not Listed		Unknown	Unknown	Unknown	Not Listed		Unknown	Unknown	Unknown	Not Listed	

City Directory Records

Temporary Number	Street	Address Number	Company	Field	Occupation	1967 Resident	Owner	Company	Field	Occupation
Park East - 11	Evans Dr		Unknown	Unknown	Unknown	Robert W. and	Υ	City Parks and Recreation	Government	Empire
Park East - 12	Eaton Ct	4281	Unknown	Unknown	Unknown	Rachel L. Peterson Glenn R. and	Y	Department Boulder Appliance	Sales/Retail	Salesman
Park East - 13	Talbot Dr	4621	n/a	n/a	n/a	Patricia A. Mason Under Construction		n/a	n/a	n/a
Park East - 2	Gilpin Dr	820	Unknown	Unknown	Unknown	Vacant		n/a	n/a	n/a
Park East - 3	Orman Dr	825	Unknown	Unknown	Unknown	Not Listed		Unknown	Unknown	Unknown
Park East - 4	Inca Pkwy	845	Unknown	Unknown	Unknown	Clifford and Jan Clossen	N	Equitable Life Insurance	Insurance	Insurance Agent
Park East - 5	Inca Pkwy	851	Unknown	Unknown	Unknown	Milford S. and Virginia R. Giffen	Y	Ball Brothers Research	Science/Research	Engineer
Park East - 7	Morgan Dr	990	Unknown	Unknown	Unknown	Richard C. and Pearl N. Rice	Y	Unknown	Building/Construction	Construction Worker
Park East - 8	Gilpin Dr		Unknown	Unknown	Unknown	Richard W. and Jeanne A. Bock	Y	Ball Brothers Research	Science/Research	Supervisor
Park East - 9	Gilpin Dr	4145	Unknown	Unknown	Unknown	Not Listed		Unknown	Unknown	Unknown
Sunset Hills - 2	Alpine North St	1500	Builder	Building/Construction	Contractor	Adolph and Evelyn Burda	Y	Unknown	Realty/Construction	General Contractor
Sunset Hills - 3	Sunset Blvd	1505	Unknown	Unknown	Unknown	Gus W. and Mary E. Neece	Υ	University of Colorado	Education	Physicist
Sunset Hills - 4	Sunset Blvd	1526	Arapahoe	Science/Research	Research Chem	Vacant		n/a	n/a	n/a
Sunset Hills - 5	North St	1547	Dental Laboratory	Science/Research	Unknown	John G. and Lois L. McDonald	Y	Boulder Dental Laboratory	Medical/Health	Owner
Sunset Hills - 6	North St	1584	University of Colorado	Education	Instructor	Charles M. and Barbara L. Mallek	N	Unknown	Unknown	Unknown
Sunset Hills - 7	Alpine Ave	1840	University of Colorado	Secretarial/Office	Tatnall- Office	Virginia Whalen; Anna Gamble; Glennys Runquist; James L. and Nancy	N	Whalen-City of Boulder; Gamble- Retired; Runquist- Women's News Editor; Miller-	Government; n/a;	Whalen- Office Secretary; Runquist- Boulder Daily Camera; Miller-
			(Tatnall); Unknown (Griffith)		Secretary	V. Miller		Advertising Manager	Newspaper/Printing	K Mart
Table Mesa - 10	Judson Dr	1110	Unknown	Unknown	Unknown	David J. and Georgia L. Peterson	Υ	Arapahoe Chem	Science/Research	Employee
Table Mesa - 12	Ithaca Dr	1195	Unknown	Unknown	Unknown	Not Listed		Unknown	Unknown	Unknown
Table Mesa - 14	Fairfield Dr	1240	n/a	n/a	n/a	Harry F. and Phyllis J. Weithoner	Υ	City of Boulder	Government	Dog Warden
Table Mesa - 15	Berea Dr	1290	Unknown	Unknown	Unknown	Joe and Olive L. Deapen	Υ	Philips Contractor	Realty/Construction	Subcontractor
Table Mesa - 16	Berea Dr	1295	Unknown	Unknown	Unknown	Viola L. Kelly	N	Wards	Retail	Wards
Table Mesa - 17	Ithaca Dr	1390	Unknown	Unknown	Unknown	Vacant		n/a	n/a	n/a
Table Mesa - 18	Judson Dr	1470	Unknown	Unknown	Unknown	Not Listed		Unknown	Unknown	Unknown
Table Mesa - 19	Table Mesa Dr	2165	Unknown	Unknown	Unknown	Not Listed		Unknown	Unknown	Unknown
Table Mesa - 2	Vassar Dr	2605	n/a	n/a	n/a	Fred L. Whitney II	Y	Whitney-Petracon Geological Consulting	Science/Research; Consulting	Employee
Table Mesa - 21	Hillsdale Cr	2220	Unknown	Unknown	Unknown	Rev Melvin and Doris Briere	Y	Mt. Calvary Lutheran Church	Religious	Pastor
Table Mesa - 22	Vassar Dr	2650	n/a	n/a	n/a	William F. and Rhoda S. Stark	Y	IBM	Science/Technology	Engineer
Table Mesa - 22	1	2695	n/a	n/a	n/a	Kenneth C. and Kathleen A. Hegy Benny C. and Julia	Y	Beech Aircraft	Science/Research; Transportation	Engineer
	Stephens Rd			lee e	Unknown	G. Long	Y	IBM	Science/Technology	Employee
Table Mesa - 24 Table Mesa - 26	La Grange Cr		Unknown	Unknown		Robert D. and				
Table Mesa - 24			Unknown	Unknown	Unknown	Robert D. and Carole H. Hartman	N	IBM	Science/Technology	Engineer
Table Mesa - 24 Table Mesa - 26 Table Mesa - 27	La Grange Cr	2825			Unknown Unknown	Carole H. Hartman Not Listed	N	IBM Unknown	Science/Technology Unknown	Unknown
Table Mesa - 24 Table Mesa - 26 Table Mesa - 27 Table Mesa - 3	La Grange Cr	2825 2820	Unknown	Unknown		Carole H. Hartman Not Listed Thomas D. and Jo Ann Ryan	N Y	Unknown Dow Chem	Unknown Science/Research	
Table Mesa - 24 Table Mesa - 26	La Grange Cr La Grange Ct Table Mesa Dr	2825 2820 4317	Unknown Unknown	Unknown Unknown	Unknown	Carole H. Hartman Not Listed Thomas D. and Jo		Unknown	Unknown Science/Research	Unknown Laboratory
Table Mesa - 24 Table Mesa - 26 Table Mesa - 27 Table Mesa - 3 Table Mesa - 30	La Grange Cr La Grange Ct Table Mesa Dr Butler Cr	2825 2820 4317 4380	Unknown Unknown Unknown	Unknown Unknown Unknown	Unknown Unknown	Carole H. Hartman Not Listed Thomas D. and Jo Ann Ryan Joseph B. Jr and	Y	Unknown Dow Chem Process Eng Beech Craft; The	Unknown Science/Research Transportation;	Unknown Laboratory Tech

City Directory Records

Temporary Number	Street	Address Number	1951 Resident	Owner	Company	Field	Occupation	1955 Resident	Owner	Company	Field	Occupation	1959 Resident	Owner	Company	Field	Occupation	1963 Resident	Owner
Table Mesa - 4	Vassar Dr	3005	Not Listed		Unknown	Unknown	Unknown	Not Listed		Unknown	Unknown	Unknown	Not Listed		Unknown	Unknown	Unknown	Not Listed	
Table Mesa - 5	Hartford Dr	609	Not Listed		Unknown	Unknown	Unknown	Not Listed		Unknown	Unknown	Unknown	Not Listed		Unknown	Unknown	Unknown	Not Listed	
Table Mesa - 6	Miami Way	930	Not Listed		Unknown	Unknown	Unknown	Not Listed		Unknown	Unknown	Unknown	Not Listed		Unknown	Unknown	Unknown	Under Construction	
Table Mesa - 7	Yale Rd	985	Not Listed		Unknown	Unknown	Unknown	Not Listed		Unknown	Unknown	Unknown	Not Listed		Unknown	Unknown	Unknown	Not Listed	
Table Mesa - 9	Hartford Dr	1070	Not Listed		Unknown	Unknown	Unknown	Not Listed		Unknown	Unknown	Unknown	Not Listed		Unknown	Unknown	Unknown	Not Listed	
Wagoner Manor - 1	Brooklawn Dr	704	Not Listed		Unknown	Unknown	Unknown	Not Listed		Unknown	Unknown	Unknown	Charles E. and Lois A. Walker	Υ	USN	Science/Research	Employee	Larry G. and Patricia S. Stiffler	Y
Wagoner Manor - 2	Brooklawn Dr	802	Not Listed		Unknown	Unknown	Unknown	Not Listed		Unknown	Unknown	Unknown	Harris B. and Barbara S. Janes	Υ	National Bureau of Standards	Science/Research	Physicist	Harris B. and Barbara S. Janes	Y
Wagoner Manor - 3	Brooklawn Dr	809	Not Listed		Unknown	Unknown	Unknown	Not Listed		Unknown	Unknown	Unknown	Samuel E. and Joan I. Cerise	Y	Dow Chemical Company	Science/Research	Engineer	Samuel Cerise	Y

City Directory Records

Temporary Number	Street	Address Number	Company	Field	Occupation	1967 Resident	Owner	Company	Field	Occupation
Table Mesa - 4	Vassar Dr	3005	n/a	n/a	n/a	John F. and Jane P. Metzler	Υ	IBM	Science/Technology	Mechanical Engineer
Table Mesa - 5	Hartford Dr	609	Unknown	Unknown	Unknown	T. K. and Gerry Deem		TelCo (Mountain States Telephone & Telegraph Company)	Communications	Consultant
Table Mesa - 6	Miami Way	930	Unknown	Unknown	Unknown	Vacant		n/a	n/a	n/a
Table Mesa - 7	Yale Rd	985	n/a	n/a	n/a	William J. and Audrey J. Foote	Y	NBS	Other	Instrument Maker
Table Mesa - 9	Hartford Dr	1070	Unknown	Unknown	Unknown	Jo E. Elliot	Y	University of Colorado	Education	Program Director
Wagoner Manor - 1	Brooklawn Dr	704	First National Bank of Boulder	IBanking	Assistant Cashier	Larry G. and Patricia S. Stiffler	Y	First National Bank	Banking	Assistant VP
Wagoner Manor - 2	Brooklawn Dr	802	National Bureau of Standards	Science/Research	Physicist	Robert A. and Mary S. Frederick	N	AMU	Education	Professor
Wagoner Manor - 3	Brooklawn Dr	809	Dow Chemical Company	Science/Research	Engineer	Samuel E. and Joan I. Cerise	Y	Dow Chem	Science/Research	Engineer

Historic Context and Survey of Post-Wo	orld War II Residential Architecture, Boulder, Colorado
	Appendix C: Tax Assessor Record Photographs



Baseline Subc	livision	
Site Number	Property Information	Assessor Photograph
5BL10856	710 30th Street Boulder, CO 80303 Ca. 1961	
5BL10857	715 37th Street Boulder, CO 80303 Ca. 1960	
5BL10858	750 32nd Street Boulder, CO 80303 Ca. 1961	

Baseline Subd	livision	
Site Number	Property Information	Assessor Photograph
5BL10859	755 31st Street Boulder, CO 80303 Ca. 1961	
5BL10860	785 31st Street Boulder, CO 80303 Ca. 1961	
5BL10861	965 37th Street Boulder, CO 80303 Ca. 1961	

Baseline Subd	livision	
Site Number	Property Information	Assessor Photograph
5Bl10862	975 36th Street Boulder, CO 80303 Ca. 1962	
Edgewood Su	bdivision	
Smithsonian Number	Property Information	Assessor Photograph
5BL10863	1980 Edgewood Drive Boulder, CO Ca. 1958	
5BL10864	2811 20th Street Boulder, CO Ca. 1956	

Baseline Subd	livision	
Site Number	Property Information	Assessor Photograph
5BL10865	2247 Edgewood Drive Boulder, CO Ca. 1957	
5BL10866	2840 19th Street Boulder, CO Ca. 1956	
5BL10867	2840 21st Street Boulder, CO Ca. 1956	

Baseline Subo	livision	
Site Number	Property Information	Assessor Photograph
5BL10868	2841 21st Street Boulder, CO	
	Ca. 1956	
5BL10870	2921 21st Street Boulder, CO Ca. 1956	
5BL10871	2990 20th Street Boulder, CO Ca. 1956	
Flatirons Park		
Smithsonian Number	Property Information	Assessor Photograph

Baseline Subdivision		
Site Number	Property Information	Assessor Photograph
5BL10872	412 Christmas Tree Drive Boulder, CO Ca. 1956	
5BL10873	425 Christmas Tree Drive Boulder, CO Ca. 1960	
5BL10874	850 Circle Drive Boulder, CO Ca. 1953-1957	

Baseline Subd	Baseline Subdivision		
Site Number	Property Information	Assessor Photograph	
5BL10875	825 Circle Drive Boulder, CO Ca. 1956		
5BL10876	870 Willow Brook Road Boulder, CO Ca. 1960		
5BL10876	870 Willow Brook Road Boulder, CO Ca. 1970		
Highland Park			
Smithsonian	Property	Assessor Photograph	


Baseline Subd	Baseline Subdivision		
Site Number	Property Information	Assessor Photograph	
Number	Information		
5BL10877	2605 Stanford Avenue Boulder, CO Ca. 1963		
5BL10878	2795 Regis Drive Boulder, CO Ca. 1962		
5BL10879	320 Colgate Avenue Boulder, CO		
	Cu. 1557		

Baseline Subd	Baseline Subdivision		
Site Number	Property Information	Assessor Photograph	
5BL10880	345 28th Street Boulder, CO Ca. 1954		
5BL10881	365 30th Street Boulder, CO Ca. 1954		
5BL10882	375 Bates Avenue Boulder, CO Ca. 1957		

Baseline Subd	Baseline Subdivision		
Site Number	Property Information	Assessor Photograph	
5BL10883	395 27th Street Boulder, CO Ca. 1952	SECTION TWP. RANGE 110 NO. Date	
5BL10884	464 South Lashley Lane Boulder, CO Ca. 1956	TAND VALUE CALCULATION	
5BL10885	2180 Kohler Drive Boulder, CO Ca. 1961		

Baseline Subdivision		
Site Number	Property Information	Assessor Photograph
5BL10886	2475 Kenwood Drive Boulder, CO Ca. 1961	
5BL10887	2590 Dartmouth Avenue Boulder, CO Ca. 1958	
5BL10888	2710 Stanford Avenue Boulder, CO Ca. 1960	

Site Number	Property Information	Assessor Photograph
5BL10889	3190 Dover Drive Boulder, CO Ca. 1958	
Interurban Pa	rk	
Smithsonian Number	Property Information	Assessor Photograph



Baseline Subdivision		
Site Number	Property Information	Assessor Photograph
5BL10892	1770 Bluebell Avenue Boulder, CO Ca. 1963	Facade
5BL10894	1860 Bluebell Avenue Boulder, CO Ca. 1954	East Side

Baseline Subo	Baseline Subdivision		
Site Number	Property Information	Assessor Photograph	
5BL10895	2032 Mariposa Avenue Boulder, CO Ca. 1954	025-8	
5BL10896	2110 Baseline Road Boulder, CO Ca. 1949		
5BL10897	2147-2149 Columbine Avenue Boulder, CO Ca. 1950		

Baseline Subo	livision	
Site Number	Property Information	Assessor Photograph
5BL10898	2220 Columbine Avenue Boulder, CO Ca. 1951	
5BL10899	2231 Columbine Avenue Boulder, CO Ca. 1946	
Martin Acres		
Smithsonian Number	Property Information	Assessor Photograph
5BL10900	305 South 42nd Street Boulder, CO Ca. 1956	

Appendix C – Tax Assessor Record Photographs

Baseline Subd	Baseline Subdivision		
Site Number	Property Information	Assessor Photograph	
5BL10901	345 South 44th Street Boulder, CO Ca. 1957		
5BL10904	465 South 40th Street Boulder, CO Ca. 1956		
5BL10905	470 South 44th Street Boulder, CO Ca. 1957		

Baseline Subo	Baseline Subdivision		
Site Number	Property Information	Assessor Photograph	
5BL10906	525 South 43rd Street Boulder, CO Ca. 1959		
5BL10907	555 South 43rd Street Boulder, CO Ca. 1959		
5BL10908	605 South 42nd Street Boulder, CO Ca. 1958		

Baseline Subc	Baseline Subdivision		
Site Number	Property Information	Assessor Photograph	
5BL10909	610 South 41st Street Boulder, CO		
	Ca. 1960		
5BL10910	730 South 45th Street Boulder, CO Ca. 1959		
5BL10911	3625 Berkley Avenue Boulder, CO Ca. 1961		

Baseline Subd	livision	
Site Number	Property Information	Assessor Photograph
5BL10912	3992 Fuller Court Boulder, CO Ca. 1960	
	Gu. 1900	
5BL10913	4550 Martin Drive Boulder, CO Ca. 1957	
5BL10914	4658 Ingram Court Boulder, CO Ca. 1961	
Sunset Hills		
Smithsonian	Property	Assessor Photograph

Baseline Subdivision			
Site Number	Property Information	Assessor Photograph	
Number	Information		
5BL10926	1500Alpine Street Boulder, CO Ca. 1957	EM HE I	
5BL10928	1505 Sunset Boulevard Boulder, CO Ca. 1951		
5BL10929	1526 Sunset Boulevard Boulder, CO Ca. 1954		

Baseline Subo	livision	
Site Number	Property Information	Assessor Photograph
5BL10930	1547 North Street Boulder, CO Ca. 1952	
5BL10931	1584 North Street Ca. 1951	
5BL10932	1840 Alpine Avenue Boulder, CO Ca. 1958	
Table Mesa		3
Smithsonian Number	Property Information	Assessor Photograph

Baseline Subc	livision	
Site Number	Property Information	Assessor Photograph
5BL10933	2605 Vassar Drive Boulder, CO Ca. 1963	
5BL10936	609 Hartford Drive Boulder, CO Ca. 1963	
5BL10939	1070 Hartford Drive Boulder, CO Ca. 1964	

Baseline Subd	Baseline Subdivision			
Site Number	Property Information	Assessor Photograph		
5BL10943	1290 Berea Drive Boulder, CO Ca. 1964			
5BL10944	1295 Berea Drive Boulder, CO Ca. 1964			
5BL10949	2650 Vassar Drive Boulder, CO Ca. 1963			

Baseline Subdivision		
Site Number	Property Information	Assessor Photograph
5BL10950	2695 Stephens Road Boulder, CO Ca. 1963	

oric Context and Survey of Post-W	orld War II Residential Architecture, Boulder, Colorado
	Appendix D: The Daily Camera Advertisements



Appendix D: The Daily Camera Advertisements

The following advertisements are from *The Daily Camera* newspaper in Boulder from the 1950s and 1960s, organized here by surveyed subdivision. The remaining advertisements are grouped according to builder or by other postwar subdivisions not surveyed in this study.

Table of Contents

Figure 1. Baseline	Subdivision, April 26, 1960	2
Figure 2. Baseline	Subdivision, June 18, 1960	3
Figure 3. Martin A	cres subdivision, July 13, 1954	4
Figure 4. Martin A	cres subdivision, July 16, 1954	5
Figure 5. Martin A	cres subdivision, July 5, 1956	6
Figure 6. Martin A	cres subdivision, July 27, 1956	7
Figure 7. Martin A	cres subdivision, May 1, 1958	8
Figure 8. Martin <i>A</i>	Acres subdivision, May 9, 1958	9
Figure 9. Martin A	cres subdivision, July 5, 1956	10
Figure 10. Martin	Acres subdivision, June 18, 1958	11
Figure 11. Martin	Acres subdivision, June 14, 1958	12
Figure 12. Martin	Acres subdivision, March 1, 1960	13
Figure 13. Martin	Acres subdivision, March 4, 1960	13
Figure 14. Martin	Acres subdivision, April 22, 1960	14
Figure 15. Martin	Acres subdivision, May 3, 1962	15
Figure 16. Table M	Nesa subdivision, May 5, 1962	16
Figure 17. Table M	Nesa subdivision, July 8, 1963	.17
_	Nesa subdivision, July 10, 1963	
	Nesa subdivision, July 12, 1963	
	Nesa subdivision, July 12, 1963	
•	Nesa subdivision, July 27, 1963	
	Nesa subdivision, June 12, 1964	
_	Nesa subdivision, June 18, 1965	
•	st and Table Mesa subdivisions, May 5, 1967	
~	Nesa subdivision, May 3, 1967	
Figure 26. Table M	Nesa subdivision, May 5, 1967	26
_	er Manor subdivision, June 4, 1955	
	Terrace subdivision, April 22, 1960	
	Terrace subdivision, May 4, 1960	
~	Terrace subdivision, June 2, 1961	
•	y Club Park subdivision, May 9, 1958	
•	y Club Park subdivision, June 30, 1958	
•	Meadows subdivision, April 23, 1960	
	t subdivision, May 9, 1952	
-	din subdivision, May 30, 1962	
	din subdivision, July 8, 1963	
-	din Meadows subdivision, June 13, 1964	
-	din Meadows subdivision, June 10, 1965	
	din Meadows subdivision, June 28, 1965	
Figure 40. Melody	Heights subdivision, June 18, 1962	40



Figure 1. The Daily Camera ad for the Baseline Subdivision, April 26, 1960




Figure 2. The Daily Camera ad for the Baseline Subdivision, June 18, 1960

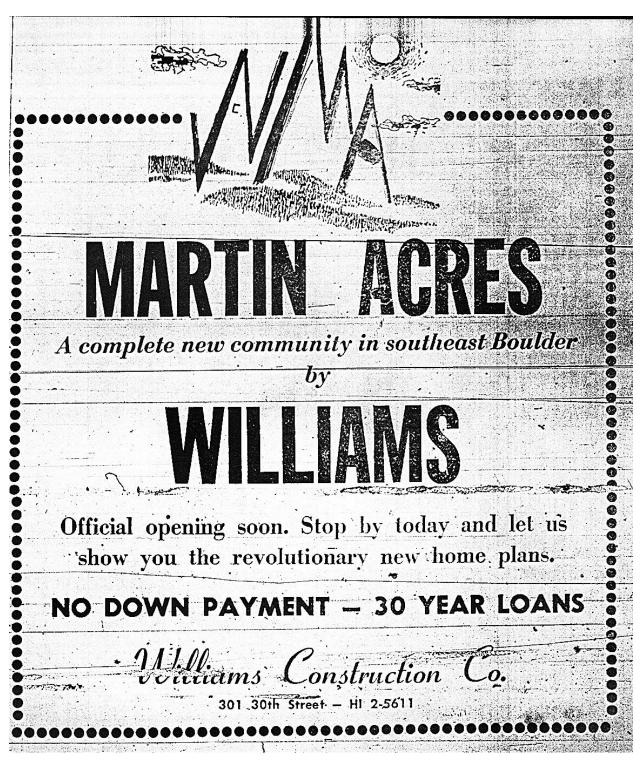


Figure 3. The Daily Camera ad for the Martin Acres subdivision, July 13, 1954



Figure 4. The Daily Camera ad for the Martin Acres subdivision, July 16, 1954




Figure 5. The Daily Camera ad for the Martin Acres subdivision, July 5, 1956

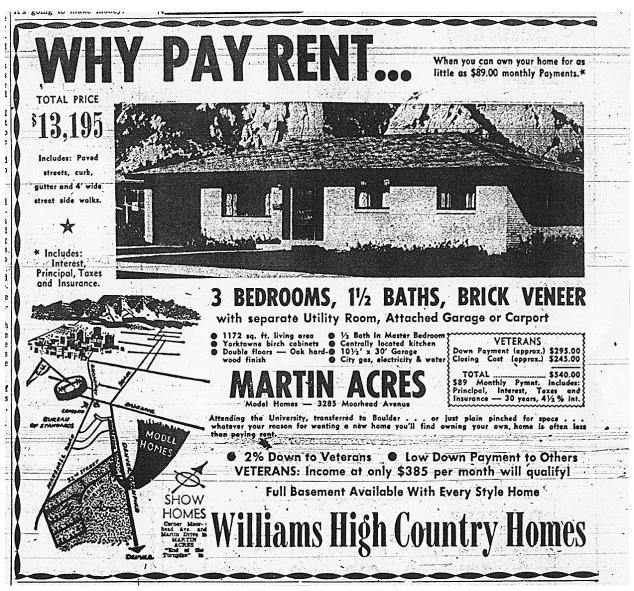


Figure 6. The Daily Camera ad for the Martin Acres subdivision, July 27, 1956




Figure 7. The Daily Camera ad for the Martin Acres subdivision, May 1, 1958



Figure 8. The Daily Camera ad for the Martin Acres subdivision, May 9, 1958



Figure 9. The Daily Camera ad for the Martin Acres subdivision, July 5, 1956



Figure 10. The Daily Camera ad for the Martin Acres subdivision, June 18, 1958




Figure 11. The Daily Camera ad for the Martin Acres subdivision, June 14, 1958

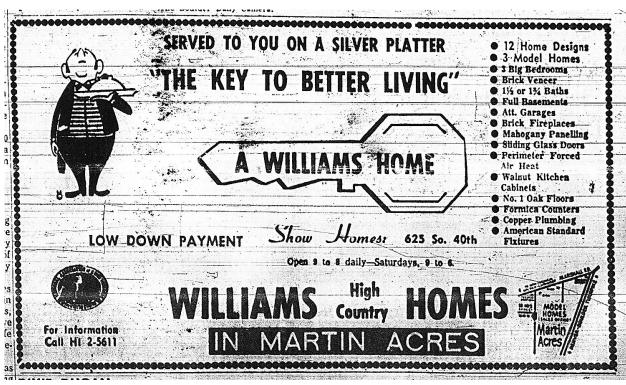


Figure 12. The Daily Camera ad for the Martin Acres subdivision, March 1, 1960



Figure 13. The Daily Camera ad for the Martin Acres subdivision, March 4, 1960



Figure 14. The Daily Camera ad for the Martin Acres subdivision, April 22, 1960



Figure 15. The Daily Camera ad for the Martin Acres subdivision, May 3, 1962



Figure 16. The Daily Camera ad for the Table Mesa subdivision, May 5, 1962



Figure 17. The Daily Camera ad for the Table Mesa subdivision, July 8, 1963



Figure 18. The Daily Camera ad for the Table Mesa subdivision, July 10, 1963

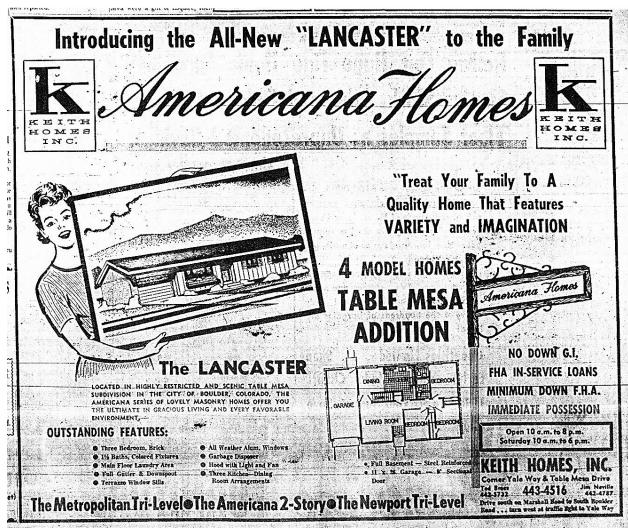


Figure 19. The Daily Camera ad for the Table Mesa subdivision, July 12, 1963



Figure 20. The Daily Camera ad for the Table Mesa subdivision, July 12, 1963

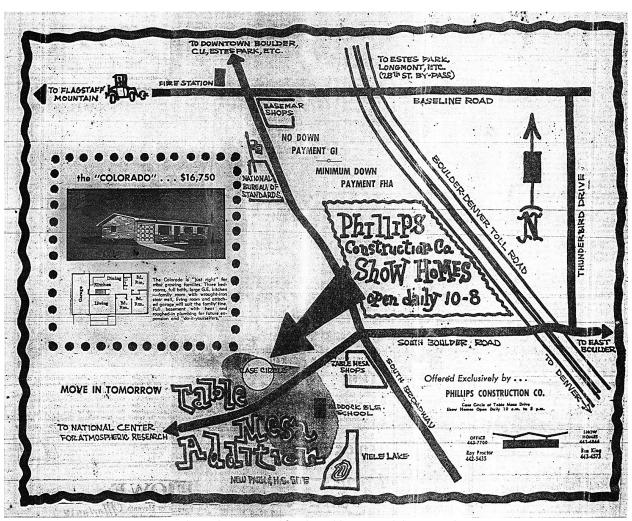


Figure 21. The Daily Camera ad for the Table Mesa subdivision, July 27, 1963



Figure 22. The Daily Camera ad for the Table Mesa subdivision, June 12, 1964




Figure 23. The Daily Camera ad for the Table Mesa subdivision, June 18, 1965




Figure 24. The Daily Camera ad for the Park East and Table Mesa subdivisions, May 5, 1967



Figure 25. The Daily Camera ad for the Table Mesa subdivision, May 3, 1967



Figure 26. The Daily Camera ad for the Table Mesa subdivision, May 5, 1967



Figure 27. The Daily Camera ad for the Wagoner Manor subdivision, June 4, 1955

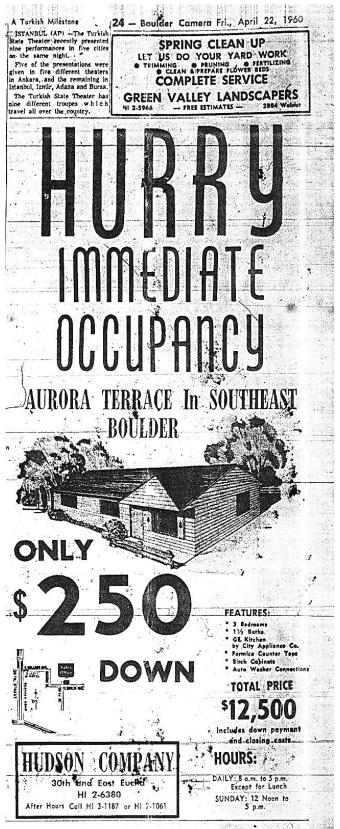


Figure 28. The Daily Camera ad for the Aurora Terrace subdivision, April 22, 1960

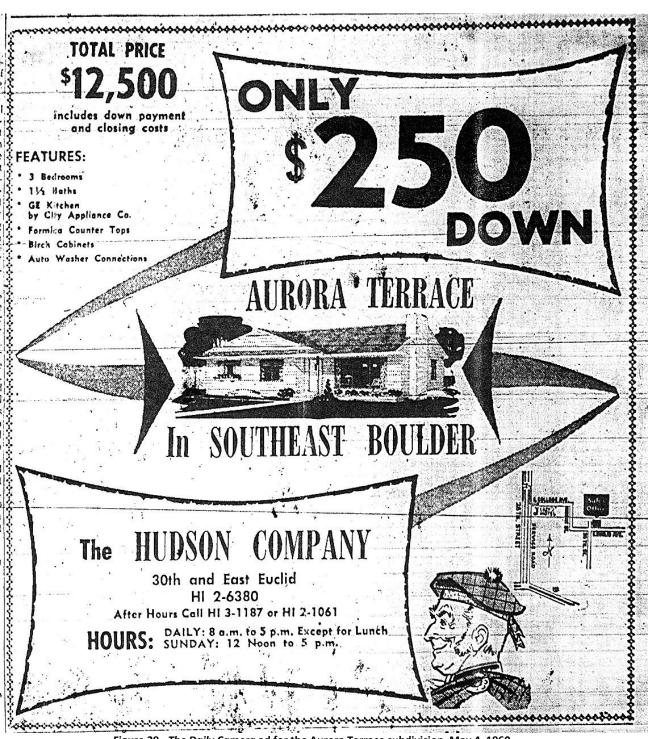


Figure 29. The Daily Camera ad for the Aurora Terrace subdivision, May 4, 1960



Figure 30. The Daily Camera ad for the Aurora Terrace subdivision, June 2, 1961



Figure 31. The Daily Camera ad for the Country Club Park subdivision, May 9, 1958



Figure 32. The Daily Camera ad for the Country Club Park subdivision, June 30, 1958

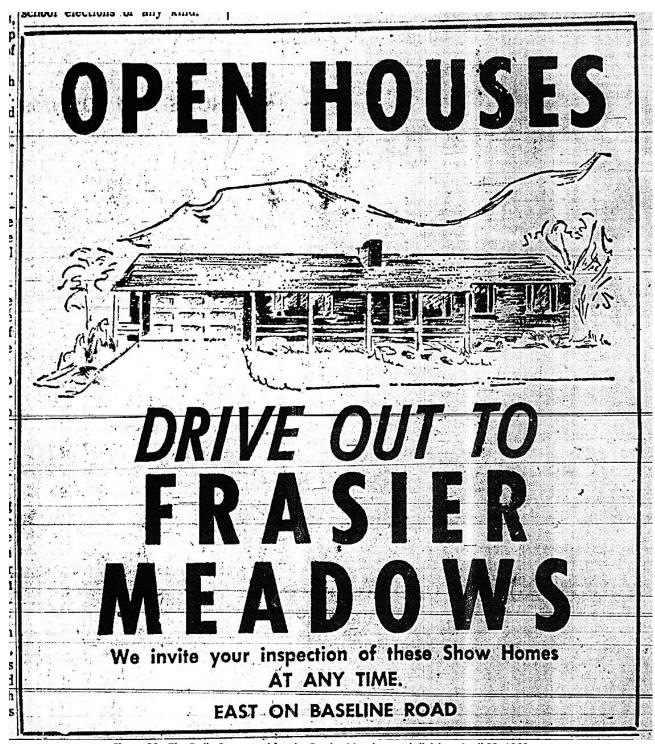


Figure 33. The Daily Camera ad for the Frasier Meadows subdivision, April 23, 1960

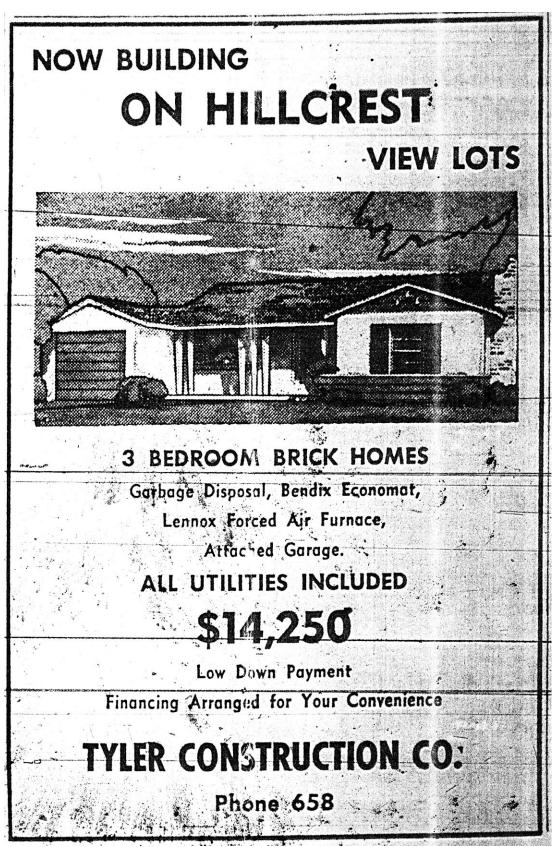


Figure 34. The Daily Camera ad for the Hillcrest subdivision, May 9, 1952



Figure 35. The Daily Camera ad for the Keewaydin subdivision, May 30, 1962



Figure 36. The Daily Camera ad for the Keewaydin subdivision, July 8, 1963



Figure 37. The Daily Camera ad for the Keewaydin Meadows subdivision, June 13, 1964



Figure 38. The Daily Camera ad for the Keewaydin Meadows subdivision, June 10, 1965



Figure 39. The Daily Camera ad for the Keewaydin Meadows subdivision, June 28, 1965

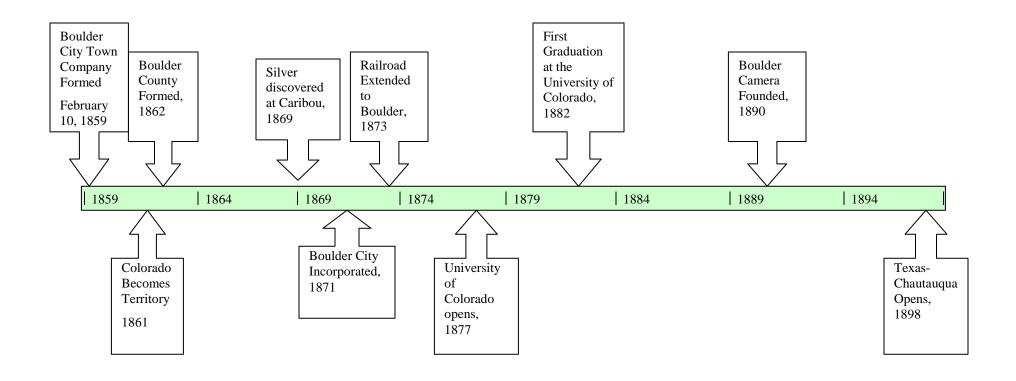


Figure 40. The Daily Camera ad for the Melody Heights subdivision, June 18, 1962

Historic Context and Survey of Post-World War II Residential Architecture, Boulder, Colorado	
	Appendix E: Timeline of Development in Boulder, 1859-1971



Boulder 1859-1900



Boulder 1900-1940

